TRACT 44624 - Plaquemines Parish, Louisiana

All of the lands now or formerly constituting the beds and bottoms of all water bodies of every nature and description as to which title is vested in the State of Louisiana, together with all islands arising therein and other lands formed by accretion or by reliction, where allowed by law, excepting tax adjudicated lands, and not presently under mineral lease on December 14, 2016, situated in Plaquemines Parish, Louisiana, and more particularly described as follows: Beginning at a point having Coordinates of X = 2,560,448.59 and Y = 282,585.49, said point being the Southwest corner of State Lease No. 21476; thence along the Southern and Eastern boundaries of said State Lease No. 21476 the following courses: East 4,433.67 feet to a point having Coordinates of X = 2,564,882.26 and Y =282,585.49, said point being the Southeast corner of said State Lease No. 21476; and North 923.19 feet to a point having Coordinates of X =2,564,882.26 and Y = 283,508.68, said point being the Southwest corner of State Lease No. 21545; thence East 3,294.96 feet along the Southern boundary of said State Lease No. 21545 to a point having Coordinates of X = 2,568,177.22 and Y = 283,508.68, said point being the Southeast corner of said State Lease No. 21545, said point also being the Southwest corner of State Lease No. 21481; thence East 4,097.81 feet along the Southern boundary of said State Lease No. 21481 to a point having Coordinates of X = 2,572,275.03 and Y = 283,508.68, said point being the Southeast corner of said State Lease No. 21481, said point also being the Southwest corner of State Lease No. 21544; thence East approximately 1,141 feet along the Southern boundary of said State Lease No. 21544 to a point having a Coordinate of Y = 283,508.68, said point being the Southeast corner of said State Lease No. 21544, said point also being on the Western boundary of State Lease No. 195, as amended; thence Southerly approximately 5,806 feet along said Western boundary of said State Lease No. 195, as amended, point having a Coordinate of Y = 278,350.00; thence to а West approximately 6,559 feet to a point having a Coordinate of Y = 278,350.00, said point being on the Northern boundary of said State Lease No. 195, as amended; thence Northwesterly and Southwesterly approximately 2,497 feet along said Northern boundary of said State Lease No. 195, as amended, to a point having a Coordinate Y = 278,350.00; thence West approximately 404 feet to a point having a Coordinate of Y = 278,350.00, said point being on said Northern boundary of said State Lease No. 195, as amended; thence Northwesterly, Westerly and Southwesterly approximately 4,131 feet along said Northern boundary of said State Lease No. 195, as amended, to a point having a Coordinate Y = 278,350.00; thence West approximately 4,356 feet to a point having Coordinates of X = 2,560,448.59 and Y = 278,350.00; thence North 4,235.49 feet to the point of beginning, LESS AND EXCEPT any portion of State Lease 195, as amended, that may lie within the above described tract, containing approximately **700** acres, all as more particularly outlined on a plat on file in the Office of Mineral Resources, Department of Natural Resources. All bearings, distances and coordinates are based on Louisiana Coordinate System of 1927, (North or South Zone), where applicable.

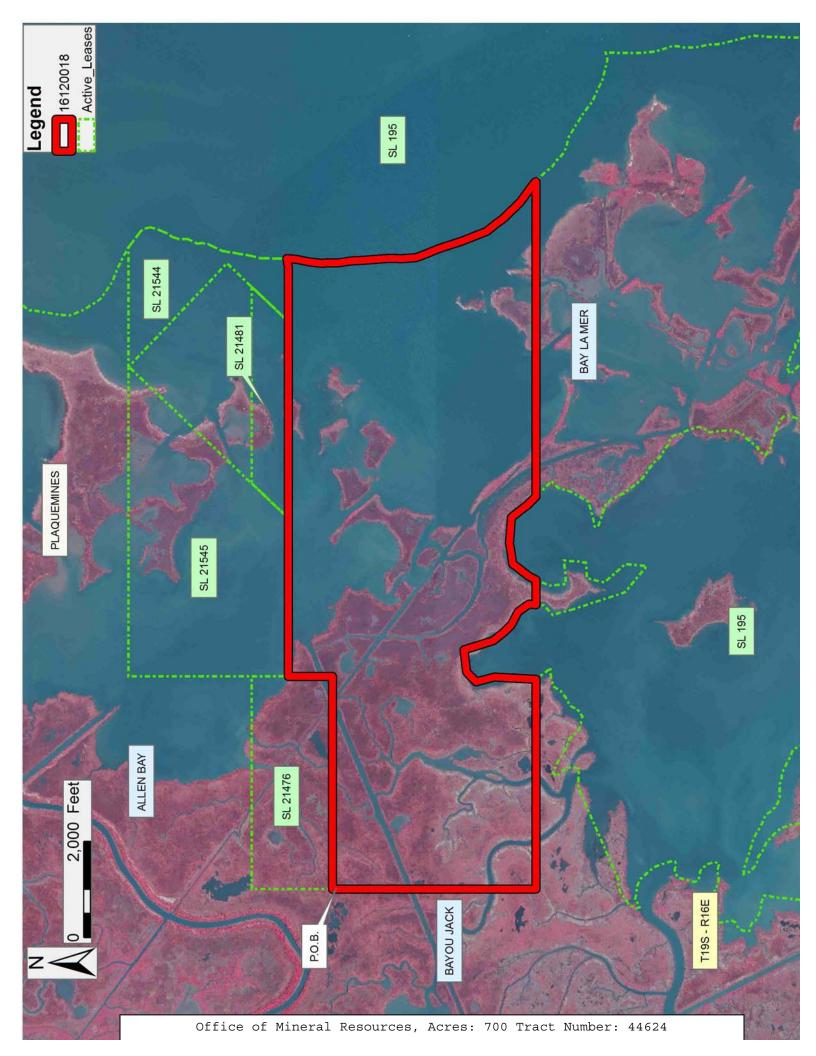
NOTE: The above description of the Tract nominated for the purpose of acquiring a mineral lease or a geophysical agreement has been provided and corrected, where required, exclusively by the nominating party. Any mineral lease or geophysical agreement selected from this Tract and awarded by the Louisiana State Mineral and Energy Board shall be without warranty of any kind, either express, implied or statutory including, but not limited to, title or the implied warranties of merchantability and fitness for a particular purpose.

An error or omission in the nominating party's Tract description may require that a State mineral lease or geophysical agreement be modified, canceled or abrogated due to the existence of conflicting leases, operating agreements, private claims or other future obligations or conditions within the Tract described. In such case, however, the Louisiana State Mineral and Energy Board shall not be obligated to refund any consideration paid by the Lessee prior to such modification, cancellation or abrogation including, but not limited to, bonuses, rentals and royalties.

NOTE: The State of Louisiana does hereby reserve, and this lease shall be subject to, the imprescriptible right of surface use in the nature of a servitude in favor of the Department of Natural Resources, including its Offices and Commissions, for the sole purpose of implementing, constructing, servicing and maintaining approved coastal zone management and/or restoration projects. Utilization of any and all rights derived under this lease by the mineral lessee, its agents, successors or assigns, shall not interfere with nor hinder the reasonable surface use by the Department of Natural Resources, its Offices or Commissions, as herein above reserved.

NOTE: This tract is located in an area designated by the Louisiana Legislature or the Wildlife and Fisheries Commission as a Public Oyster Seed Ground, Reservation, or area of Calcasieu or Sabine Lake. Proposed projects occurring in these areas will be evaluated on a case by case basis by Louisiana Department of Wildlife & Fisheries. Modifications to proposed project features including, but not limited to, access routes, well sites, flowlines, and appurtenant structures maybe required by the Louisiana Department of Wildlife and Fisheries. In addition, compensatory mitigation will be required to offset unavoidable habitat impacts.

Bidder		Price/ Acre	Rental	Oil	Gas	Other
	Payment	Acre				



TRACT 44625 - Plaquemines Parish, Louisiana

All of the lands now or formerly constituting the beds and bottoms of all water bodies of every nature and description as to which title is vested in the State of Louisiana, together with all islands arising therein and other lands formed by accretion or by reliction, where allowed by law, excepting tax adjudicated lands, and not presently under mineral lease on December 14, 2016, situated in Plaquemines Parish, Louisiana, and more particularly described as follows: Beginning at a point having Coordinates of X = 2,556,905.00 and Y = 268,955.00; thence North 41 degrees 36 minutes seconds West 6,750.52 feet to a point having Coordinates of X = 47 2,552,422.00 and Y = 274,002.00; thence North 62 degrees 48 minutes 33 seconds East 8,477.89 feet to a point having Coordinates of Х = 2,559,963.00 and Y = 277,876.00; thence South 46 degrees 00 minutes 26 seconds East approximately 1,550 feet to a point on a Western boundary of State Lease No. 195, as amended; thence Southeasterly approximately 8,600 feet along the Western and Southern boundaries of said State Lease No. 195, as amended, to a point of intersection with a line commencing at a point having Coordinates of X = 2,556,905.00 and Y = 268,955.00 and having a bearing of North 48 degrees 44 minutes 46 seconds East; thence South 48 degrees 44 minutes 46 seconds West approximately 4,390 feet to the point of beginning, LESS AND EXCEPT any portion of State Lease 195, as amended, that may lie within the above described tract, and LESS AND EXCEPT any right, title, and interest in lands owned by and not under lease from the State of Louisiana, on behalf of the Plaquemines Parish School Board, situated in Section 16, Township 19 South, Range 16 East, Plaquemines Parish, Louisiana, contained within the above described tract, containing approximately 86 acres, all as more particularly outlined on a plat on file in the Office of Mineral Resources, Department of Natural Resources. All bearings, distances and coordinates are based on Louisiana Coordinate System of 1927, (North or South Zone), where applicable.

NOTE: The above description of the Tract nominated for the purpose of acquiring a mineral lease or a geophysical agreement has been provided and corrected, where required, exclusively by the nominating party. Any mineral lease or geophysical agreement selected from this Tract and awarded by the Louisiana State Mineral and Energy Board shall be without warranty of any kind, either express, implied or statutory including, but not limited to, title or the implied warranties of merchantability and fitness for a particular purpose.

An error or omission in the nominating party's Tract description may require that a State mineral lease or geophysical agreement be modified, canceled or abrogated due to the existence of conflicting leases, operating agreements, private claims or other future obligations or conditions within the Tract described. In such case, however, the Louisiana State Mineral and Energy Board shall not be obligated to refund any consideration paid by the Lessee prior to such modification, cancellation or abrogation including, but not limited to, bonuses, rentals and royalties. NOTE: The State of Louisiana does hereby reserve, and this lease shall be subject to, the imprescriptible right of surface use in the nature of a servitude in favor of the Department of Natural Resources, including its and Commissions, for the sole purpose implementing, Offices of constructing, servicing and maintaining approved coastal zone management and/or restoration projects. Utilization of any and all rights derived under this lease by the mineral lessee, its agents, successors or assigns, shall not interfere with nor hinder the reasonable surface use by the Department of Natural Resources, its Offices or Commissions, as herein above reserved.

Bidder	Cash	Price/	Rental	Oil	Gas	Other
	Payment	Acre				



TRACT 44626 - Plaquemines Parish, Louisiana

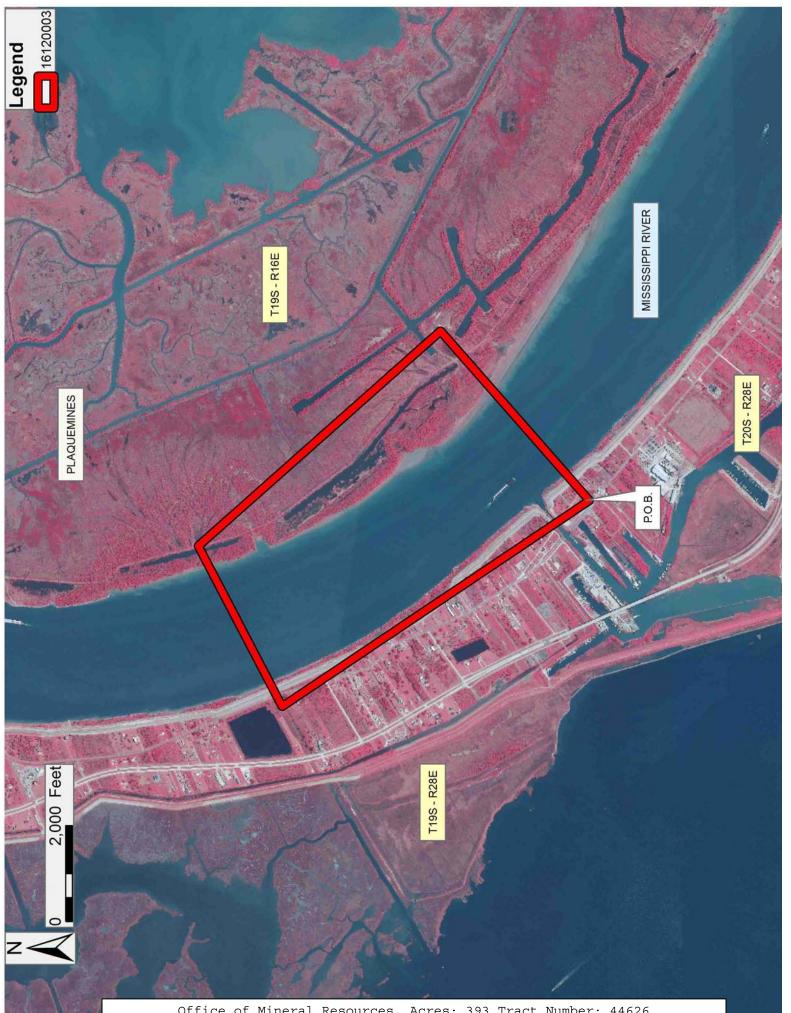
All of the lands now or formerly constituting the beds and bottoms of all water bodies of every nature and description as to which title is vested in the State of Louisiana, together with all islands arising therein and other lands formed by accretion or by reliction, where allowed by law, excepting tax adjudicated lands, and not presently under mineral lease on December 14, 2016, situated in Plaquemines Parish, Louisiana, and more particularly described as follows: Beginning at a point having Coordinates of X = 2,553,371.56 and Y = 265,855.83; thence North 33 degrees 52 minutes 01 seconds West 7,705.00 feet to a point having Coordinates of X = 2,549,077.82 and Y = 272,253.55; thence North 62 degrees 23 minutes 53 East 3,773.67 feet to a point having Coordinates seconds of Х = 2,552,422.00 and Y = 274,002.00; thence South 41 degrees 36 minutes 47 seconds East 6,750.52 feet to a point having Coordinates of X = 2,556,905.00 and Y = 268,955.00; thence South 48 degrees 44 minutes 46 seconds West 4,700.01 feet to the point of beginning, containing approximately 393 acres, all as more particularly outlined on a plat on file in the Office of Mineral Resources, Department of Natural Resources. All bearings, distances and coordinates are based on Louisiana Coordinate System of 1927, (North or South Zone), where applicable.

NOTE: The above description of the Tract nominated for the purpose of acquiring a mineral lease or a geophysical agreement has been provided and corrected, where required, exclusively by the nominating party. Any mineral lease or geophysical agreement selected from this Tract and awarded by the Louisiana State Mineral and Energy Board shall be without warranty of any kind, either express, implied or statutory including, but not limited to, title or the implied warranties of merchantability and fitness for a particular purpose.

An error or omission in the nominating party's Tract description may require that a State mineral lease or geophysical agreement be modified, canceled or abrogated due to the existence of conflicting leases, operating agreements, private claims or other future obligations or conditions within the Tract described. In such case, however, the Louisiana State Mineral and Energy Board shall not be obligated to refund any consideration paid by the Lessee prior to such modification, cancellation or abrogation including, but not limited to, bonuses, rentals and royalties.

NOTE: The State of Louisiana does hereby reserve, and this lease shall be subject to, the imprescriptible right of surface use in the nature of a servitude in favor of the Department of Natural Resources, including its Offices and Commissions, for the sole purpose of implementing, constructing, servicing and maintaining approved coastal zone management and/or restoration projects. Utilization of any and all rights derived under this lease by the mineral lessee, its agents, successors or assigns, shall not interfere with nor hinder the reasonable surface use by the Department of Natural Resources, its Offices or Commissions, as herein above reserved.

Bidder	Cash	Price/	Rental	Oil	Gas	Other
	Payment	Acre				



Office of Mineral Resources, Acres: 393 Tract Number: 44626

TRACT 44627 - Plaquemines Parish, Louisiana

All of the lands now or formerly constituting the beds and bottoms of all water bodies of every nature and description as to which title is vested in the State of Louisiana, together with all islands arising therein and other lands formed by accretion or by reliction, where allowed by law, excepting tax adjudicated lands, and not presently under mineral lease on December 14, 2016, situated in Plaquemines Parish, Louisiana, and more particularly described as follows: Beginning at a point having Coordinates of X = 2,564,239.89 and Y = 263,104.12; thence North 51 degrees 25 minutes 17 seconds West 9,382.61 feet to a point having Coordinates of X = 2,556,905.00 and Y = 268,955.00; hence North 48 degrees 44 minutes 46 seconds East 4,390 feet, more or less, to a point on a Southern boundary of State Lease No. 195, as amended; thence along said Southern boundary of said State Lease No. 195, as amended, to a point of intersection with a line commencing at a point having Coordinates of X = 2,564,239.89 and Y =263,104.12 and having a bearing of North 31 degrees 34 minutes 24 seconds East; thence South 31 degrees 34 minutes 24 seconds West approximately 7,000 feet to the beginning, LESS AND EXCEPT any right, title, and interest in lands owned by and not under lease from the State of Louisiana, on behalf of the Plaquemines Parish School Board, situated in Section 16, Township 19 South, Range 16 East, Plaquemines Parish, Louisiana, contained within the above described tract, and LESS AND EXCEPT any portion of State Lease 195, as amended, that may lie within the above described tract, containing approximately **110** acres, all as more particularly outlined on a plat on file in the Office of Mineral Resources, Department of Natural Resources. All bearings, distances and coordinates are based on Louisiana Coordinate System of 1927, (North or South Zone), where applicable.

NOTE: The above description of the Tract nominated for the purpose of acquiring a mineral lease or a geophysical agreement has been provided and corrected, where required, exclusively by the nominating party. Any mineral lease or geophysical agreement selected from this Tract and awarded by the Louisiana State Mineral and Energy Board shall be without warranty of any kind, either express, implied or statutory including, but not limited to, title or the implied warranties of merchantability and fitness for a particular purpose.

An error or omission in the nominating party's Tract description may require that a State mineral lease or geophysical agreement be modified, canceled or abrogated due to the existence of conflicting leases, operating agreements, private claims or other future obligations or conditions within the Tract described. In such case, however, the Louisiana State Mineral and Energy Board shall not be obligated to refund any consideration paid by the Lessee prior to such modification, cancellation or abrogation including, but not limited to, bonuses, rentals and royalties. NOTE: The State of Louisiana does hereby reserve, and this lease shall be subject to, the imprescriptible right of surface use in the nature of a servitude in favor of the Department of Natural Resources, including its Offices and Commissions, for the sole purpose of implementing, constructing, servicing and maintaining approved coastal zone management and/or restoration projects. Utilization of any and all rights derived under this lease by the mineral lessee, its agents, successors or assigns, shall not interfere with nor hinder the reasonable surface use by the Department of Natural Resources, its Offices or Commissions, as herein above reserved.

Bidder	Cash	Price/	Rental	Oil	Gas	Other
	Payment	Acre				



Office of Mineral Resources, Acres: 110 Tract Number: 44627

TRACT 44628 - Plaquemines Parish, Louisiana

All of the lands now or formerly constituting the beds and bottoms of all water bodies of every nature and description as to which title is vested in the State of Louisiana, together with all islands arising therein and other lands formed by accretion or by reliction, where allowed by law, excepting tax adjudicated lands, and not presently under mineral lease on December 14, 2016, situated in Plaquemines Parish, Louisiana, and more particularly described as follows: Beginning at a point having Coordinates of X = 2,556,811.90 and Y = 262,970.36, said point being the Westernmost corner of State Lease No. 18165, as amended; thence North 50 degrees 00 minutes 46 seconds West 4,490.20 feet to a point having Coordinates of X = 2,553,371.56 and Y = 265,855.83; thence North 48 degrees 44 minutes 46 East 4,700.01 feet to having Coordinates seconds а point of Х 2,556,905.00 and Y = 268,955.00;thence South 51 degrees 25 minutes 17 9,382.61 feet to point having Coordinates seconds East а of Х = 2,564,239.89 and Y = 263,104.12; thence South 31 degrees 08 minutes 39 seconds West 3,924.81 feet to а point having Coordinates of Х = 2,562,210.00 and Y = 259,745.00; thence North 63 degrees 25 minutes 19 seconds West 3,275.89 feet to а point having Coordinates of Х = 2,559,280.29 and Y = 261,210.69; thence North 54 degrees 47 minutes 00 seconds East 571.80 feet to a point having Coordinates of X = 2,559,747.44and Y = 261,540.43, said point being the Southernmost corner of State Lease No. 21187, as amended; thence along the Eastern and Northern boundaries of said State Lease No. 21187, as amended, the following courses: North 54 degrees 46 minutes 47 seconds East 325.37 feet to a point having Coordinates of X = 2,560,013.25 and Y = 261,728.08; North 77 degrees 32 minutes 35 seconds East 1,965.40 feet to a point having Coordinates of X = 2,561,932.38 and Y = 262,152.03; and North 33 degrees 07 minutes 58 seconds West 250.01 feet to a point having Coordinates of X 2,561,795.73 and Y = 262,361.39, said point being the northernmost = corner of said State Lease No. 21187, as amended, said point also being on the Eastern boundary of said State Lease No. 18165, as amended; thence along the Eastern, Northern and Western boundaries of said State Lease No. 18165, as amended, the following courses: North 76 degrees 00 minutes 01 seconds East 877.94 feet to a point having Coordinates of X = 2,562,647.59and Y = 262,573.78; North 55 degrees 21 minutes 25 seconds West 1,558.96 feet to a point having Coordinates of X = 2,561,365.02 and Y = 263,459.99; North 40 degrees 25 minutes 04 seconds West 1,150.61 feet to a point having Coordinates of X = 2,560,619.02 and Y = 264,335.99; North 49 degrees 36 minutes 00 seconds West 308.59 feet to a point having Coordinates of X = 2,560,384.01 and Y = 264,536.00; North 56 degrees 45 minutes 05 seconds West 683.97 feet to a point having Coordinates of X = 2,559,812.01 and Y = 264,911.00; North 66 degrees 02 minutes 15 seconds West 384.11 feet to a point having Coordinates of X = 2,559,461.00 and Y =265,067.00; North 69 degrees 24 minutes 47 seconds West 726.99 feet to a point having Coordinates of X = 2,558,780.44 and Y = 265,322.63; and South 39 degrees 55 minutes 30 seconds West 2,537.02 feet to a point being its Southwest corner having Coordinates of X = 2,557,152.23and Υ = 263,377.02; thence South 39 degrees 55 minutes 32 seconds West 530.28 feet

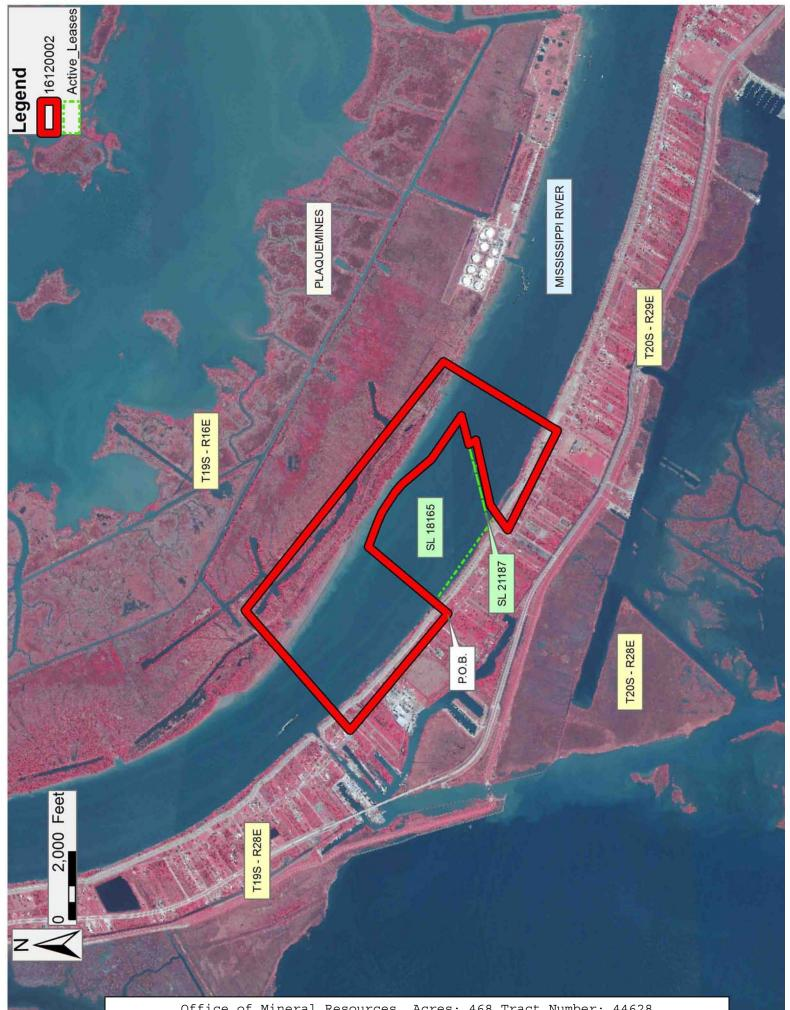
to the point of beginning, **LESS AND EXCEPT** any right, title, and interest in lands owned by and not under lease from the State of Louisiana, on behalf of the Plaquemines Parish School Board, situated in Section 16, Township 19 South, Range 16 East, Plaquemines Parish, Louisiana, contained within the above described tract, containing approximately **468 acres**, all as more particularly outlined on a plat on file in the Office of Mineral Resources, Department of Natural Resources. All bearings, distances and coordinates are based on Louisiana Coordinate System of 1927, (North or South Zone), where applicable.

NOTE: The above description of the Tract nominated for the purpose of acquiring a mineral lease or a geophysical agreement has been provided and corrected, where required, exclusively by the nominating party. Any mineral lease or geophysical agreement selected from this Tract and awarded by the Louisiana State Mineral and Energy Board shall be without warranty of any kind, either express, implied or statutory including, but not limited to, title or the implied warranties of merchantability and fitness for a particular purpose.

An error or omission in the nominating party's Tract description may require that a State mineral lease or geophysical agreement be modified, canceled or abrogated due to the existence of conflicting leases, operating agreements, private claims or other future obligations or conditions within the Tract described. In such case, however, the Louisiana State Mineral and Energy Board shall not be obligated to refund any consideration paid by the Lessee prior to such modification, cancellation or abrogation including, but not limited to, bonuses, rentals and royalties.

NOTE: The State of Louisiana does hereby reserve, and this lease shall be subject to, the imprescriptible right of surface use in the nature of a servitude in favor of the Department of Natural Resources, including its Offices and Commissions, for the sole purpose of implementing, constructing, servicing and maintaining approved coastal zone management and/or restoration projects. Utilization of any and all rights derived under this lease by the mineral lessee, its agents, successors or assigns, shall not interfere with nor hinder the reasonable surface use by the Department of Natural Resources, its Offices or Commissions, as herein above reserved.

Bidder	Cash	Price/ Acre	Rental	Oil	Gas	Other
	Payment	Acre				



TRACT 44629 - Plaquemines Parish, Louisiana

All of the lands now or formerly constituting the beds and bottoms of all water bodies of every nature and description as to which title is vested in the State of Louisiana, together with all islands arising therein and other lands formed by accretion or by reliction, where allowed by law, excepting tax adjudicated lands, and not presently under mineral lease on December 14, 2016, situated in Plaquemines Parish, Louisiana, and more particularly described as follows: Beginning at a point having Coordinates of X = 2,564,239.89 and Y = 263,104.12; thence North 31 degrees 36 minutes seconds East approximately 7,000 feet, to a point on a Southern 50 boundary of State Lease No. 195, as amended; thence Southeasterly 10,550 feet along said Southern boundary of said State Lease No. 195, as amended, to a point of intersection with a North-South line having a Coordinate of X = 2,575,558.00; thence South approximately 6,800 feet to a point having Coordinates of X = 2,575,558.00 and Y = 259,029.78; thence North 74 degrees 36 minutes 51 seconds West 6,012.48 feet to a point having Coordinates of X = 2,569,761.00 and Y = 260,625.00; thence North 65 degrees 49 minutes 07 seconds West 6,052.17 feet to the point of beginning, LESS AND EXCEPT any portion of State Lease 195, as amended, that may lie within the above described tract, containing approximately 78 acres, all as more particularly outlined on a plat on file in the Office of Mineral Resources, Department of Natural Resources. All bearings, distances and coordinates are based on Louisiana Coordinate System of 1927, (North or South Zone), where applicable.

NOTE: The above description of the Tract nominated for the purpose of acquiring a mineral lease or a geophysical agreement has been provided and corrected, where required, exclusively by the nominating party. Any mineral lease or geophysical agreement selected from this Tract and awarded by the Louisiana State Mineral and Energy Board shall be without warranty of any kind, either express, implied or statutory including, but not limited to, title or the implied warranties of merchantability and fitness for a particular purpose.

An error or omission in the nominating party's Tract description may require that a State mineral lease or geophysical agreement be modified, canceled or abrogated due to the existence of conflicting leases, operating agreements, private claims or other future obligations or conditions within the Tract described. In such case, however, the Louisiana State Mineral and Energy Board shall not be obligated to refund consideration paid by the Lessee prior to such modification, any cancellation or abrogation including, but not limited to, bonuses, rentals and royalties.

NOTE: The State of Louisiana does hereby reserve, and this lease shall be subject to, the imprescriptible right of surface use in the nature of a servitude in favor of the Department of Natural Resources, including its Offices and Commissions, for the sole purpose of implementing, constructing, servicing and maintaining approved coastal zone management and/or restoration projects. Utilization of any and all rights derived under this lease by the mineral lessee, its agents, successors or assigns, shall not interfere with nor hinder the reasonable surface use by the Department of Natural Resources, its Offices or Commissions, as herein above reserved.

Bidder	Cash	Price/	Rental	Oil	Gas	Other
	Payment	Acre				



TRACT 44630 - Plaquemines Parish, Louisiana

All of the lands now or formerly constituting the beds and bottoms of all water bodies of every nature and description as to which title is vested in the State of Louisiana, together with all islands arising therein and other lands formed by accretion or by reliction, where allowed by law, excepting tax adjudicated lands, and not presently under mineral lease on December 14, 2016, situated in Plaquemines Parish, Louisiana, and more particularly described as follows: Beginning at a point having Coordinates of X = 2,562,210.00 and Y = 259,745.00; thence North 31 degrees 08 minutes 39 seconds East 3,924.81 feet to a point having Coordinates of X = 2,564,239.89 and Y = 263,104.12; thence South 65 degrees 49 minutes 07 seconds East 6,052.17 feet to a point having Coordinates of Х = 2,569,761.00 and Y = 260,625.00; thence South 74 degrees 36 minutes 51 seconds East 6,012.48 feet to a point having Coordinates of Х = 2,575,558.00 and Y = 259,029.78; thence South 3,526.34 feet to a point having Coordinates of X = 2,575,558.00 and Y = 255,503.44; thence North 75 degrees 26 minutes 34 seconds West 7,394.38 feet to a point having Coordinates of X = 2,568,401.00 and Y = 257,362.00; Thence North 68 degrees 56 minutes 51 seconds West 6,633.79 feet to the point of beginning, containing approximately 863 acres, all as more particularly outlined on a plat on file in the Office of Mineral Resources, Department of Natural Resources. All bearings, distances and coordinates are based on Louisiana Coordinate System of 1927, (North or South Zone), where applicable.

NOTE: The above description of the Tract nominated for the purpose of acquiring a mineral lease or a geophysical agreement has been provided and corrected, where required, exclusively by the nominating party. Any mineral lease or geophysical agreement selected from this Tract and awarded by the Louisiana State Mineral and Energy Board shall be without warranty of any kind, either express, implied or statutory including, but not limited to, title or the implied warranties of merchantability and fitness for a particular purpose.

An error or omission in the nominating party's Tract description may require that a State mineral lease or geophysical agreement be modified, canceled or abrogated due to the existence of conflicting leases, operating agreements, private claims or other future obligations or conditions within the Tract described. In such case, however, the Louisiana State Mineral and Energy Board shall not be obligated to refund any consideration paid by the Lessee prior to such modification, cancellation or abrogation including, but not limited to, bonuses, rentals and royalties.

NOTE: The State of Louisiana does hereby reserve, and this lease shall be subject to, the imprescriptible right of surface use in the nature of a servitude in favor of the Department of Natural Resources, including its Offices and Commissions, for the sole purpose of implementing, constructing, servicing and maintaining approved coastal zone management and/or restoration projects. Utilization of any and all rights derived under this lease by the mineral lessee, its agents, successors or assigns, shall not interfere with nor hinder the reasonable surface use by the Department of Natural Resources, its Offices or Commissions, as herein above reserved.

Bidder	Cash	Price/	Rental	Oil	Gas	Other
	Payment	Acre				



TRACT 44631 - Terrebonne Parish, Louisiana

All of the lands now or formerly constituting the beds and bottoms of all water bodies of every nature and description as to which title is vested in the State of Louisiana, together with all islands arising therein and other lands formed by accretion or by reliction, where allowed by law, excepting tax adjudicated lands, and not presently under mineral lease on December 14, 2016, situated in Terrebonne Parish, Louisiana, and more particularly described as follows: Beginning at a point having Coordinates of X = 2,032,144.03 and Y = 255,194.30; thence East 7,530.43 feet to a point having Coordinates of X = 2,039,674.46 and Y = 255,194.30; thence South 18,480.00 feet to a point having Coordinates of X = 2,039,674.46 and Y = 236,714.30; thence West 7,530.43 feet to a point having Coordinates of X = 2,032,144.03 and Y = 236,714.30; thence North 18,480.00 feet to the point of beginning, LESS AND EXCEPT any right, title and interest in lands owned by and not under lease from the State of Louisiana, on behalf of the Terrebonne Parish School Board, situated in Section 16, Township 20 South, Range 12 East, Terrebonne Parish, Louisiana, contained within the above described tract, containing approximately **2,235** acres, all as more particularly outlined on a plat on file in the Office of Mineral Resources, Department of Natural Resources. All bearings, distances and coordinates are based on Louisiana Coordinate System of 1927, (North or South Zone), where applicable.

NOTE: The above description of the Tract nominated for the purpose of acquiring a mineral lease or a geophysical agreement has been provided and corrected, where required, exclusively by the nominating party. Any mineral lease or geophysical agreement selected from this Tract and awarded by the Louisiana State Mineral and Energy Board shall be without warranty of any kind, either express, implied or statutory including, but not limited to, title or the implied warranties of merchantability and fitness for a particular purpose.

An error or omission in the nominating party's Tract description may require that a State mineral lease or geophysical agreement be modified, canceled or abrogated due to the existence of conflicting leases, operating agreements, private claims or other future obligations or conditions within the Tract described. In such case, however, the Louisiana State Mineral and Energy Board shall not be obligated to refund any consideration paid by the Lessee prior to such modification, cancellation or abrogation including, but not limited to, bonuses, rentals and royalties.

NOTE: The State of Louisiana does hereby reserve, and this lease shall be subject to, the imprescriptible right of surface use in the nature of a servitude in favor of the Department of Natural Resources, including its Offices and Commissions, for the sole purpose of implementing, constructing, servicing and maintaining approved coastal zone management and/or restoration projects. Utilization of any and all rights derived under this lease by the mineral lessee, its agents, successors or assigns, shall not interfere with nor hinder the reasonable surface use by the Department of Natural Resources, its Offices or Commissions, as herein above reserved.

Applicant: THEOPHILUS OIL, GAS & LAND SERVICES, LLC

Bidder	Cash	Price/ Acre	Rental	Oil	Gas	Other
	Payment	Acre				



TRACT 44632 - Terrebonne Parish, Louisiana

All of the lands now or formerly constituting the beds and bottoms of all water bodies of every nature and description as to which title is vested in the State of Louisiana, together with all islands arising therein and other lands formed by accretion or by reliction, where allowed by law, excepting tax adjudicated lands, and not presently under mineral lease on December 14, 2016, situated in Terrebonne Parish, Louisiana, and more particularly described as follows: Beginning at a point having Coordinates of X = 2,039,674.46 and Y = 255,194.30; thence East 5,765.19 feet to a point having Coordinates of X = 2,045,439.66 and Y = 255,194.30; thence South 18,480.00 feet to a point having Coordinates of X = 2,045,439.66 and Y = 236,714.30; thence West 5,765.19 feet to a point having Coordinates of X = 2,039,674.46 and Y = 236,714.30; thence North 18,480.00 feet to the point of beginning, containing approximately 2,445.85 acres, all as more particularly outlined on a plat on file in the Office of Mineral Resources, Department of Natural Resources. All bearings, distances and coordinates are based on Louisiana Coordinate System of 1927, (North or South Zone), where applicable.

NOTE: The above description of the Tract nominated for the purpose of acquiring a mineral lease or a geophysical agreement has been provided and corrected, where required, exclusively by the nominating party. Any mineral lease or geophysical agreement selected from this Tract and awarded by the Louisiana State Mineral and Energy Board shall be without warranty of any kind, either express, implied or statutory including, but not limited to, title or the implied warranties of merchantability and fitness for a particular purpose.

An error or omission in the nominating party's Tract description may require that a State mineral lease or geophysical agreement be modified, canceled or abrogated due to the existence of conflicting leases, operating agreements, private claims or other future obligations or conditions within the Tract described. In such case, however, the Louisiana State Mineral and Energy Board shall not be obligated to refund any consideration paid by the Lessee prior to such modification, cancellation or abrogation including, but not limited to, bonuses, rentals and royalties.

NOTE: The State of Louisiana does hereby reserve, and this lease shall be subject to, the imprescriptible right of surface use in the nature of a servitude in favor of the Department of Natural Resources, including its Offices and Commissions, for the sole purpose of implementing, constructing, servicing and maintaining approved coastal zone management and/or restoration projects. Utilization of any and all rights derived under this lease by the mineral lessee, its agents, successors or assigns, shall not interfere with nor hinder the reasonable surface use by the Department of Natural Resources, its Offices or Commissions, as herein above reserved.

Applicant: THEOPHILUS OIL, GAS & LAND SERVICES, LLC

Bidder	Cash	Price/	Rental	Oil	Gas	Other
	Payment	Acre				



TRACT 44633 - Terrebonne Parish, Louisiana

All of the lands now or formerly constituting the beds and bottoms of all water bodies of every nature and description as to which title is vested in the State of Louisiana, together with all islands arising therein and other lands formed by accretion or by reliction, where allowed by law, excepting tax adjudicated lands, and not presently under mineral lease on December 14, 2016, situated in Terrebonne Parish, Louisiana, and more particularly described as follows: Beginning at a point having Coordinates of X = 2,045,439.66 and Y = 255,194.30; thence East 5,000.00 feet to a point having Coordinates of X = 2,050,439.66 and Y = 255,194.30; thence South 18,480.00 feet to a point having Coordinates of X = 2,050,439.66 and Y = 236,714.30; thence West 5,000.00 feet to a point having Coordinates of X = 2,045,439.66 and Y = 236,714.30; thence North 18,480.00 feet to the point of beginning, containing approximately **2,037 acres**, all as more particularly outlined on a plat on file in the Office of Mineral Resources, Department of Natural Resources. All bearings, distances and coordinates are based on Louisiana Coordinate System of 1927, (North or South Zone), where applicable.

NOTE: The above description of the Tract nominated for the purpose of acquiring a mineral lease or a geophysical agreement has been provided and corrected, where required, exclusively by the nominating party. Any mineral lease or geophysical agreement selected from this Tract and awarded by the Louisiana State Mineral and Energy Board shall be without warranty of any kind, either express, implied or statutory including, but not limited to, title or the implied warranties of merchantability and fitness for a particular purpose.

An error or omission in the nominating party's Tract description may require that a State mineral lease or geophysical agreement be modified, canceled or abrogated due to the existence of conflicting leases, operating agreements, private claims or other future obligations or conditions within the Tract described. In such case, however, the Louisiana State Mineral and Energy Board shall not be obligated to refund any consideration paid by the Lessee prior to such modification, cancellation or abrogation including, but not limited to, bonuses, rentals and royalties.

NOTE: The State of Louisiana does hereby reserve, and this lease shall be subject to, the imprescriptible right of surface use in the nature of a servitude in favor of the Department of Natural Resources, including its Offices and Commissions, for the sole purpose of implementing, constructing, servicing and maintaining approved coastal zone management and/or restoration projects. Utilization of any and all rights derived under this lease by the mineral lessee, its agents, successors or assigns, shall not interfere with nor hinder the reasonable surface use by the Department of Natural Resources, its Offices or Commissions, as herein above reserved.

Applicant: THEOPHILUS OIL, GAS & LAND SERVICES, LLC

Bidder	Cash	Price/	Rental	Oil	Gas	Other
	Payment	Acre				

