## TRACT 39537 - Vermilion Parish, Louisiana

A portion of all State owned lands, including high and marsh lands and land now or formerly constituting the beds and bottoms of any water body, within the boundaries of the Rockefeller Wildlife Refuge and Game Preserve, not presently under mineral lease by the State of Louisiana on December 12, 2007, situated in Vermilion Parish, Louisiana, and described as follows: Beginning at a point having Coordinates of X = 1,607,357.00and Y = 349,390.00; thence West approximately 124 feet to a point on the East line of Section 16, Township 16 South, Range 2 West, Southwestern Land District, Vermilion Parish, Louisiana, having a Coordinate of Y = 349,390.00; thence along the boundary of said Section 16 the following courses: Northerly approximately 204 feet; Westerly approximately 5,268 feet and Southerly approximately 247 feet to a point having a Coordinate of Y = 349,390.00; thence West approximately 2,525 feet to a point having Coordinates of X = 1,599,436.43 and Y = 349,390.00; thence Northerly approximately 5,628 feet to a point on the boundary of the Rockefeller Wildlife Refuge; thence Easterly approximately 7,932 feet to a point on the boundary of said Rockefeller Wildlife Refuge; thence, leaving the boundary of said Rockefeller Wildlife Refuge, Southerly approximately 5,510 feet to the point of beginning, LESS AND EXCEPT any portion of Section 16, Township 16 South, Range 2 West, Southwestern Land District, which lies within the above described tract, ALSO LESS AND EXCEPT any portion of the above described tract which may fall outside the boundaries of the Rockefeller Wildlife Refuge, containing approximately 983 acres, all as more particularly outlined on a plat on file in the Office of Resources, Department of Natural Resources. All distances and coordinates are based on Louisiana Coordinate System of 1927, (South Zone).

NOTE: The above description of the Tract nominated for lease has been provided and corrected, where required, exclusively by the nomination party. Any mineral lease selected from this Tract and awarded by the Louisiana State Mineral Board shall be without warranty of any kind, either express, implied, or statutory, including, but not limited to, the implied warranties of merchantability and fitness for a particular purpose. Should the mineral lease awarded by the Louisiana State Mineral Board be subsequently modified, cancelled or abrogated due existence of conflicting leases, operating agreements, private claims or other future obligations or conditions which may affect all or any portion of the leased Tract, it shall not relieve the Lessee of the obligation to pay any bonus due thereon to the Louisiana State Mineral Board, nor shall the Louisiana State Mineral Board be obligated to refund any consideration such modification, cancellation, paid by the Lessor prior to abrogation, including, but not limited to, bonuses, rentals and royalties.

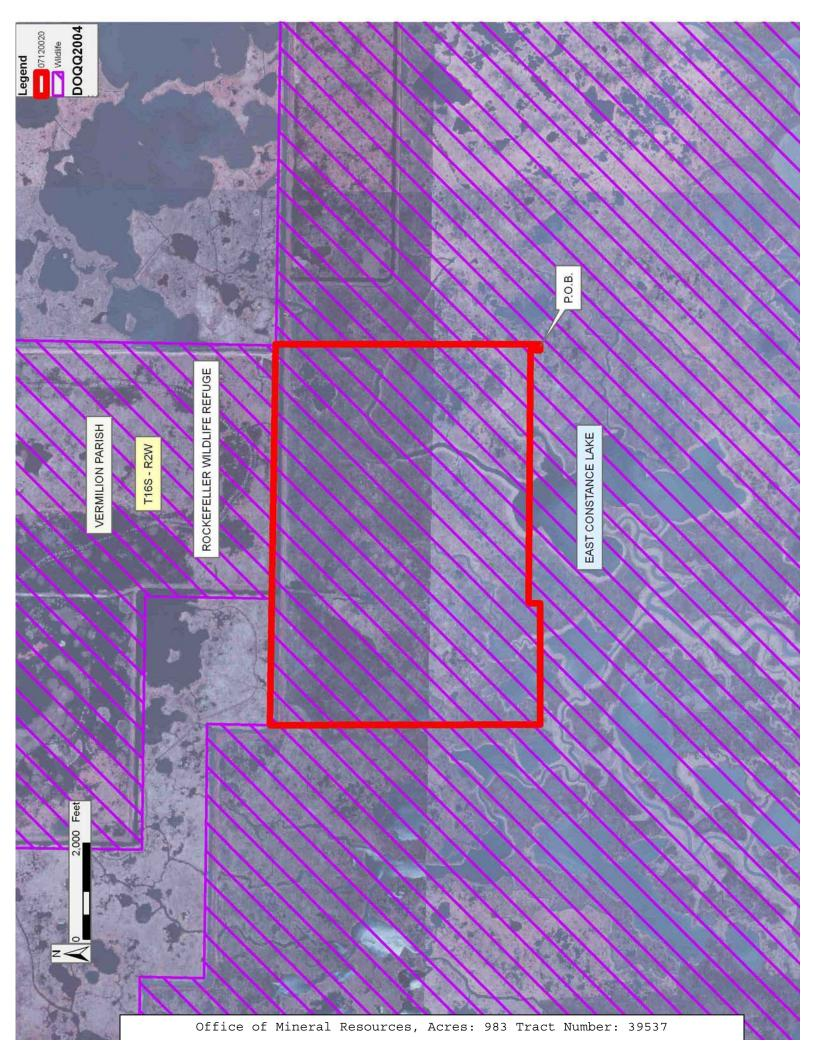
NOTE: The Office of Mineral Resources will require a minimum bonus of \$350 per acre and a minimum royalty of 25%.

NOTE: The mineral lease is located within the Rockefeller Wildlife Refuge under the jurisdiction of the Louisiana Department of Wildlife and Fisheries which has promulgated rules and regulations for the protection of game and wildlife on the aforesaid Tract and, therefore, shall be subject to said rules and regulations, a copy of which shall be attached to the mineral lease. In addition to the specific rules and regulations applicable, the following shall apply regarding operations under this mineral lease:

- 1. No activities will be allowed without written authorization from the Louisiana Department of Wildlife and Fisheries.
- 2. Projects will be evaluated on a case by case basis. Modifications to projects may be required including, but not limited to, access routes, spoil placement, well sites, flow lines and other appurtenant structures.
- 3. Mitigation will be required to offset avoidable wetland impacts.
- 4. Removal of all structures, facilities and equipment will be required within 120 days of abandonment unless otherwise agreed to by the Louisiana Department of Wildlife and Fisheries.
- 5. No activities will be allowed during the hunting season unless approved by the Department.
- 6. Compliance with the said WMA regulations will be required unless otherwise specified by the Department.
- 7. Prior to submitting applications for wetland permits to Federal and State permitting agencies the lease holder shall coordinate project details with the Louisiana Department of Wildlife and Fisheries, Fur and Refuge Division. Contact person for the Department will be Mike Windham at (504) 568-5886.

NOTE: The State of Louisiana does hereby reserve, and this lease shall be subject to, the imprescriptible right of surface use in the nature of a servitude in favor of the Department of Natural Resources, including its Offices and Commissions, for the sole purpose of implementing, constructing, servicing and maintaining approved coastal zone management and/or restoration projects. Utilization of any and all rights derived under this lease by the mineral lessee, its agents, successors or assigns, shall not interfere with nor hinder the reasonable surface use by the Department of Natural Resources, its Offices or Commissions, as herein above reserved.

Bidder	Cash Payment	Price/ Acre	Rental	Oil	Gas	Other



## TRACT 39538 - Vermilion Parish, Louisiana

A portion of all State owned lands, including high and marsh lands and land now or formerly constituting the beds and bottoms of any water body, within the boundaries of the Rockefeller Wildlife Refuge and Game Preserve, not presently under mineral lease by the State of Louisiana on December 12, 2007, situated in Vermilion Parish, Louisiana, and described as follows: Beginning at a point having Coordinates of X = 1,615,247.00and Y = 349,390.00; thence West 7,890.00 feet to a point having Coordinates of X = 1,607,357.00 and Y = 349,390.00; thence Northerly approximately 5,510 feet to a point on the boundary of the Rockefeller Wildlife Refuge; thence Easterly approximately 7,891 feet along the boundary of said Rockefeller Wildlife Refuge to a point; thence leaving said Rockefeller Wildlife Refuge boundary, Southerly approximately 5,402 feet to the point of beginning, LESS AND EXCEPT any portion of the above described tract which may fall outside the boundaries of the Rockefeller Wildlife Refuge and Game Preserve, containing approximately 988 acres, all as more particularly outlined on a plat on file in the Office of Mineral Resources, Department of Natural Resources. All bearings, distances and coordinates are based on Louisiana Coordinate System of 1927, (South Zone).

NOTE: The above description of the Tract nominated for lease has been provided and corrected, where required, exclusively by the nomination party. Any mineral lease selected from this Tract and awarded by the Louisiana State Mineral Board shall be without warranty of any kind, either express, implied, or statutory, including, but not limited to, the implied warranties of merchantability and fitness for a particular purpose. Should the mineral lease awarded by the Louisiana State Mineral Board be subsequently modified, cancelled or abrogated due to the existence of conflicting leases, operating agreements, private claims or other future obligations or conditions which may affect all or any portion of the leased Tract, it shall not relieve the Lessee of the obligation to pay any bonus due thereon to the Louisiana State Mineral Board, nor shall the Louisiana State Mineral Board be obligated to refund any consideration paid by the Lessor prior to such modification, cancellation, or abrogation, including, but not limited to, bonuses, rentals and royalties.

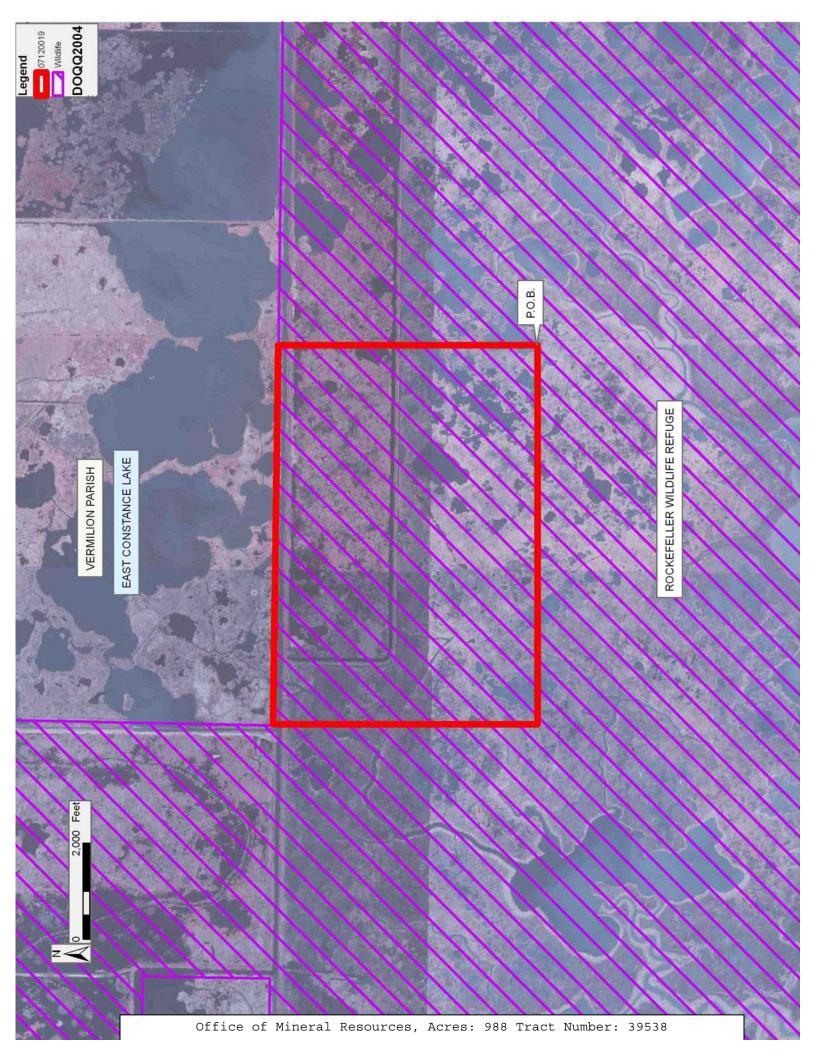
NOTE: The Office of Mineral Resources will require a minimum bonus of \$350 per acre and a minimum royalty of 25%.

NOTE: The mineral lease is located within the Rockefeller Wildlife Refuge under the jurisdiction of the Louisiana Department of Wildlife and Fisheries which has promulgated rules and regulations for the protection of game and wildlife on the aforesaid Tract and, therefore, shall be subject to said rules and regulations, a copy of which shall be attached to the mineral lease. In addition to the specific rules and regulations applicable, the following shall apply regarding operations under this mineral lease:

- 1. No activities will be allowed without written authorization from the Louisiana Department of Wildlife and Fisheries.
- 2. Projects will be evaluated on a case by case basis. Modifications to projects may be required including, but not limited to, access routes, spoil placement, well sites, flow lines and other appurtenant structures.
- 3. Mitigation will be required to offset avoidable wetland impacts.
- 4. Removal of all structures, facilities and equipment will be required within 120 days of abandonment unless otherwise agreed to by the Louisiana Department of Wildlife and Fisheries.
- 5. No activities will be allowed during the hunting season unless approved by the Department.
- 6. Compliance with the said WMA regulations will be required unless otherwise specified by the Department.
- 7. Prior to submitting applications for wetland permits to Federal and State permitting agencies the lease holder shall coordinate project details with the Louisiana Department of Wildlife and Fisheries, Fur and Refuge Division. Contact person for the Department will be Mike Windham at (504) 568-5886.

NOTE: The State of Louisiana does hereby reserve, and this lease shall be subject to, the imprescriptible right of surface use in the nature of a servitude in favor of the Department of Natural Resources, including its Offices and Commissions, for the sole purpose of implementing, constructing, servicing and maintaining approved coastal zone management and/or restoration projects. Utilization of any and all rights derived under this lease by the mineral lessee, its agents, successors or assigns, shall not interfere with nor hinder the reasonable surface use by the Department of Natural Resources, its Offices or Commissions, as herein above reserved.

Bidder	Cash	Price/	Rental	Oil	Gas	Other
	Payment	Acre				



## TRACT 39539 - Vermilion Parish, Louisiana

A portion of all State owned lands, including high and marsh lands and land now or formerly constituting the beds and bottoms of any water body, within the boundaries of the Rockefeller Wildlife Refuge and Game Preserve, not presently under mineral lease by the State of Louisiana on December 12, 2007, situated in Vermilion Parish, Louisiana, and described as follows: Beginning at a point having Coordinates of X = 1,599,436.43and Y = 349,390.00; thence East approximately 2,525 feet to a point on the West line of Section 16, Township 16 South, Range 2 West, Southwestern Land District, Vermilion Parish, Louisiana, having a Coordinate of Y = 349,390.00; thence along the boundary of said Section 16 the following courses: Southerly approximately 5,044 feet; Easterly approximately 5,248 feet and Northerly approximately 5,065 feet to a point having a Coordinate of Y = 349,390.00; thence East approximately 124 feet to a point having Coordinates of X = 1,607,357.00 and Y = 349,390.00; thence South 10,397.00 feet to a point having Coordinates of X = 1,607,357.00 and Y = 338,993.00; thence West 7,900.93 feet to a point having Coordinates of 1,599,456.07 and Y = 338,993.00; thence North 00 degrees 06 minutes 30 seconds West 10,397.02 feet to the point of beginning, LESS AND EXCEPT any portion of Section 16, Township 16 South, Range 2 West, Southwestern Land District, which lies within the above described tract, ALSO LESS AND EXCEPT any portion of the above described tract which may fall outside the boundaries of the Rockefeller Wildlife Refuge, containing approximately 1,278 acres, all as more particularly outlined on a plat on file in the Office of Mineral Resources, Department of Natural Resources. bearings, distances and coordinates are based on Louisiana Coordinate System of 1927, (South Zone).

NOTE: The above description of the Tract nominated for lease has been provided and corrected, where required, exclusively by the nomination party. Any mineral lease selected from this Tract and awarded by the Louisiana State Mineral Board shall be without warranty of any kind, either express, implied, or statutory, including, but not limited to, the implied warranties of merchantability and fitness for a particular purpose. Should the mineral lease awarded by the Louisiana State Mineral Board be subsequently modified, cancelled or abrogated due existence of conflicting leases, operating agreements, private claims or other future obligations or conditions which may affect all or any portion of the leased Tract, it shall not relieve the Lessee of the obligation to pay any bonus due thereon to the Louisiana State Mineral Board, nor shall the Louisiana State Mineral Board be obligated to refund any consideration paid by the Lessor prior to such modification, cancellation, abrogation, including, but not limited to, bonuses, rentals and royalties.

NOTE: The Office of Mineral Resources will require a minimum bonus of \$350 per acre and a minimum royalty of 25%.

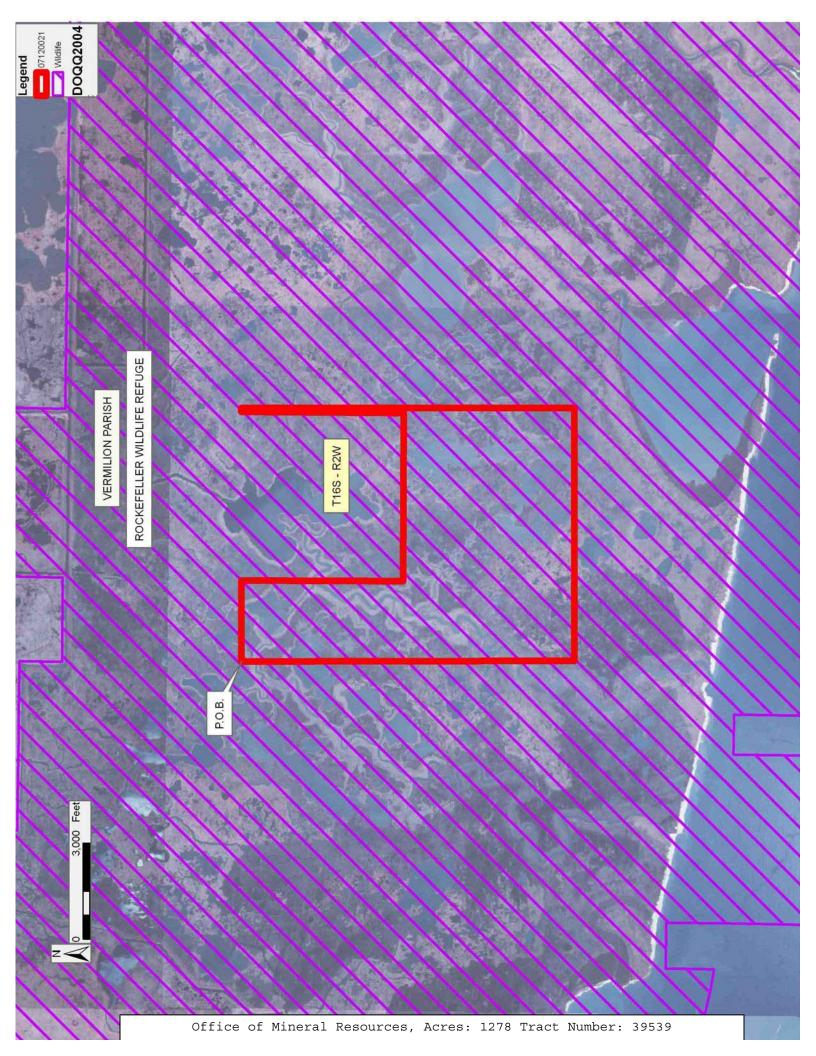
NOTE: The mineral lease is located within the Rockefeller Wildlife Refuge under the jurisdiction of the Louisiana Department of Wildlife and

Fisheries which has promulgated rules and regulations for the protection of game and wildlife on the aforesaid Tract and, therefore, shall be subject to said rules and regulations, a copy of which shall be attached to the mineral lease. In addition to the specific rules and regulations applicable, the following shall apply regarding operations under this mineral lease:

- 1. No activities will be allowed without written authorization from the Louisiana Department of Wildlife and Fisheries.
- 2. Projects will be evaluated on a case by case basis. Modifications to projects may be required including, but not limited to, access routes, spoil placement, well sites, flow lines and other appurtenant structures.
- 3. Mitigation will be required to offset avoidable wetland impacts.
- 4. Removal of all structures, facilities and equipment will be required within 120 days of abandonment unless otherwise agreed to by the Louisiana Department of Wildlife and Fisheries.
- 5. No activities will be allowed during the hunting season unless approved by the Department.
- 6. Compliance with the said WMA regulations will be required unless otherwise specified by the Department.
- 7. Prior to submitting applications for wetland permits to Federal and State permitting agencies the lease holder shall coordinate project details with the Louisiana Department of Wildlife and Fisheries, Fur and Refuge Division. Contact person for the Department will be Mike Windham at (504) 568-5886.

NOTE: The State of Louisiana does hereby reserve, and this lease shall be subject to, the imprescriptible right of surface use in the nature of a servitude in favor of the Department of Natural Resources, including its Commissions, for the sole purpose of implementing, and constructing, servicing and maintaining approved coastal zone management and/or restoration projects. Utilization of any and all rights derived under this lease by the mineral lessee, its agents, successors or assigns, shall not interfere with nor hinder the reasonable surface use by the Department of Natural Resources, its Offices or Commissions, as herein above reserved.

Bidder	Cash	Price/	Rental	Oil	Gas	Other
	Payment	Acre				



## TRACT 39540 - Vermilion Parish, Louisiana

A portion of all State owned lands, including high and marsh lands and land now or formerly constituting the beds and bottoms of any water body, within the boundaries of the Rockefeller Wildlife Refuge and Game Preserve, not presently under mineral lease by the State of Louisiana on December 12, 2007, situated in Vermilion Parish, Louisiana, and described as follows: Beginning at a point having Coordinates of X = 1,615,247.00and Y = 349,390.00; thence South 10,397.00 feet to a point having Coordinates of X = 1,615,247.00 and Y = 338,993.00; thence West 7,890.00 feet to a point having Coordinates of X = 1,607,357.00 and Y = 338,993.00; thence North 10,397.00 feet to a point having Coordinates of X = 1,607,357.00 and Y = 349,390.00; thence East 7,890.00 feet to the point of beginning, LESS AND EXCEPT any portion of the above described tract which may fall outside the boundaries of the Rockefeller Wildlife Refuge and Game Preserve, containing approximately 1,883 acres, all particularly outlined on a plat on file in the Office of Mineral Resources, Department of Natural Resources. All bearings, distances and coordinates are based on Louisiana Coordinate System of 1927, (South Zone).

NOTE: The above description of the Tract nominated for lease has been provided and corrected, where required, exclusively by the nomination party. Any mineral lease selected from this Tract and awarded by the Louisiana State Mineral Board shall be without warranty of any kind, either express, implied, or statutory, including, but not limited to, the implied warranties of merchantability and fitness for a particular purpose. Should the mineral lease awarded by the Louisiana State Mineral Board be subsequently modified, cancelled or abrogated due to the existence of conflicting leases, operating agreements, private claims or other future obligations or conditions which may affect all or any portion of the leased Tract, it shall not relieve the Lessee of the obligation to pay any bonus due thereon to the Louisiana State Mineral Board, nor shall the Louisiana State Mineral Board be obligated to refund any consideration paid by the Lessor prior to such modification, cancellation, or abrogation, including, but not limited to, bonuses, rentals and royalties.

NOTE: The Office of Mineral Resources will require a minimum bonus of \$350 per acre and a minimum royalty of 25%.

NOTE: The mineral lease is located within the Rockefeller Wildlife Refuge under the jurisdiction of the Louisiana Department of Wildlife and Fisheries which has promulgated rules and regulations for the protection of game and wildlife on the aforesaid Tract and, therefore, shall be subject to said rules and regulations, a copy of which shall be attached to the mineral lease. In addition to the specific rules and regulations applicable, the following shall apply regarding operations under this mineral lease:

1. No activities will be allowed without written authorization from the Louisiana Department of Wildlife and Fisheries.

- 2. Projects will be evaluated on a case by case basis. Modifications to projects may be required including, but not limited to, access routes, spoil placement, well sites, flow lines and other appurtenant structures.
- 3. Mitigation will be required to offset avoidable wetland impacts.
- 4. Removal of all structures, facilities and equipment will be required within 120 days of abandonment unless otherwise agreed to by the Louisiana Department of Wildlife and Fisheries.
- 5. No activities will be allowed during the hunting season unless approved by the Department.
- 6. Compliance with the said WMA regulations will be required unless otherwise specified by the Department.
- 7. Prior to submitting applications for wetland permits to Federal and State permitting agencies the lease holder shall coordinate project details with the Louisiana Department of Wildlife and Fisheries, Fur and Refuge Division. Contact person for the Department will be Mike Windham at (504) 568-5886.

NOTE: The State of Louisiana does hereby reserve, and this lease shall be subject to, the imprescriptible right of surface use in the nature of a servitude in favor of the Department of Natural Resources, including its Offices and Commissions, for the sole purpose of implementing, constructing, servicing and maintaining approved coastal zone management and/or restoration projects. Utilization of any and all rights derived under this lease by the mineral lessee, its agents, successors or assigns, shall not interfere with nor hinder the reasonable surface use by the Department of Natural Resources, its Offices or Commissions, as herein above reserved.

Bidder	Cash	Price/	Rental	Oil	Gas	Other
	Payment	Acre				

