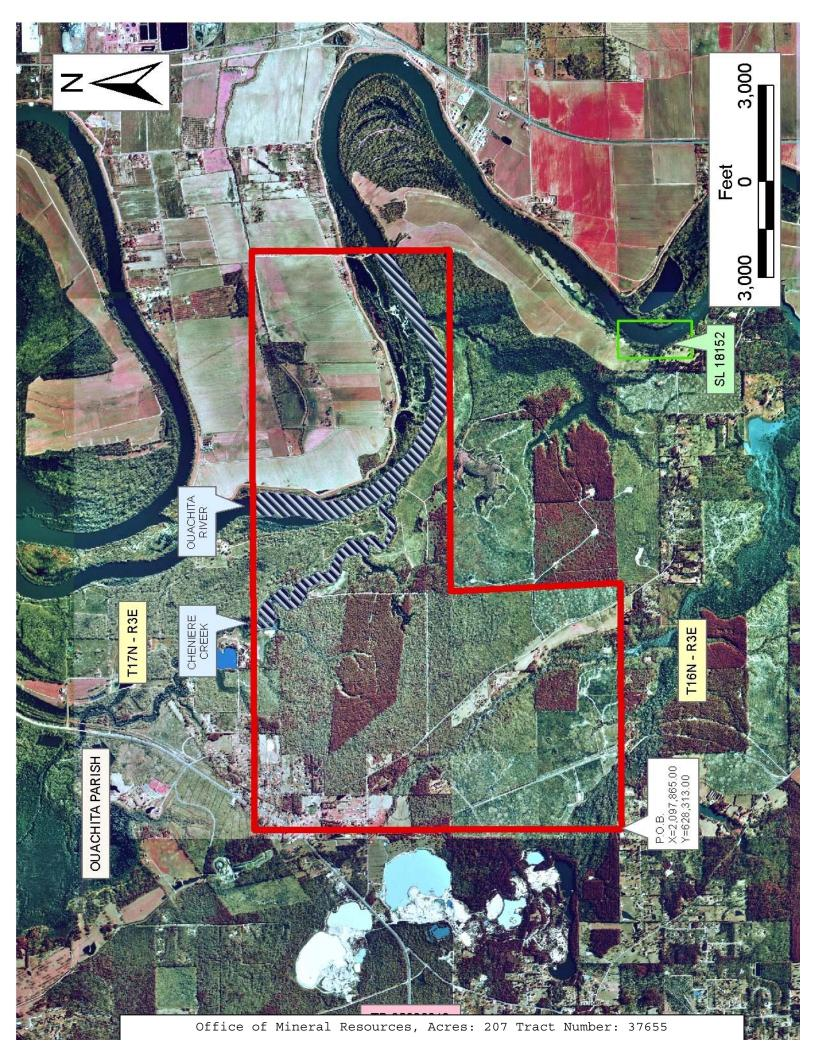
TRACT 37655 - Ouachita Parish, Louisiana

All of the lands now or formerly constituting the beds and bottoms of all water bodies of every nature and description the title of which vests in the State of Louisiana, together with all islands arising therein and other lands formed by accretion or by reliction, where allowed by law, excepting tax adjudicated lands, and not presently under mineral lease on August 10, 2005, situated in Ouachita Parish, Louisiana, and more particularly described as follows: Beginning at a point having Coordinates of X = 2,097,865.00 and Y = 628,313.00; thence North 11,469.00 feet to a point having Coordinates of X = 2,097,865.00 and Y = 639,782.00; thence East 18,100.00 feet to a point having Coordinates of X = 2,115,965.00 and Y = 639,782.00; thence South 6,177.00 feet to a point having Coordinates of X = 2,115,965.00 Y = 633,605.00; thence North 89 degrees 57 minutes 25 seconds West 10,666.00 feet to a point having Coordinates of 2,105,299.00 and Y = 633,613.00; thence South 02 degrees 42 minutes 11 seconds East 5,258.85 feet to a point having Coordinates of 2,105,547.00 and Y = 628,360.00; thence South 00 degrees 16 minutes 48 seconds West 47.00 feet to a point having Coordinates of X = 2,105,546.77and Y = 628,313.00; thence West 7,681.77 to the point of beginning, containing approximately 207 acres, all as more particularly outlined on a plat on file in the Office of Mineral Resources, Department of Natural Resources. All bearings, distances and coordinates are based on Louisiana Coordinate System of 1927, (North or South Zone), where applicable.

Bidder	Cash Payment	Price/ Acre	Rental	Oil	Gas	Other
	Payment	Acre				

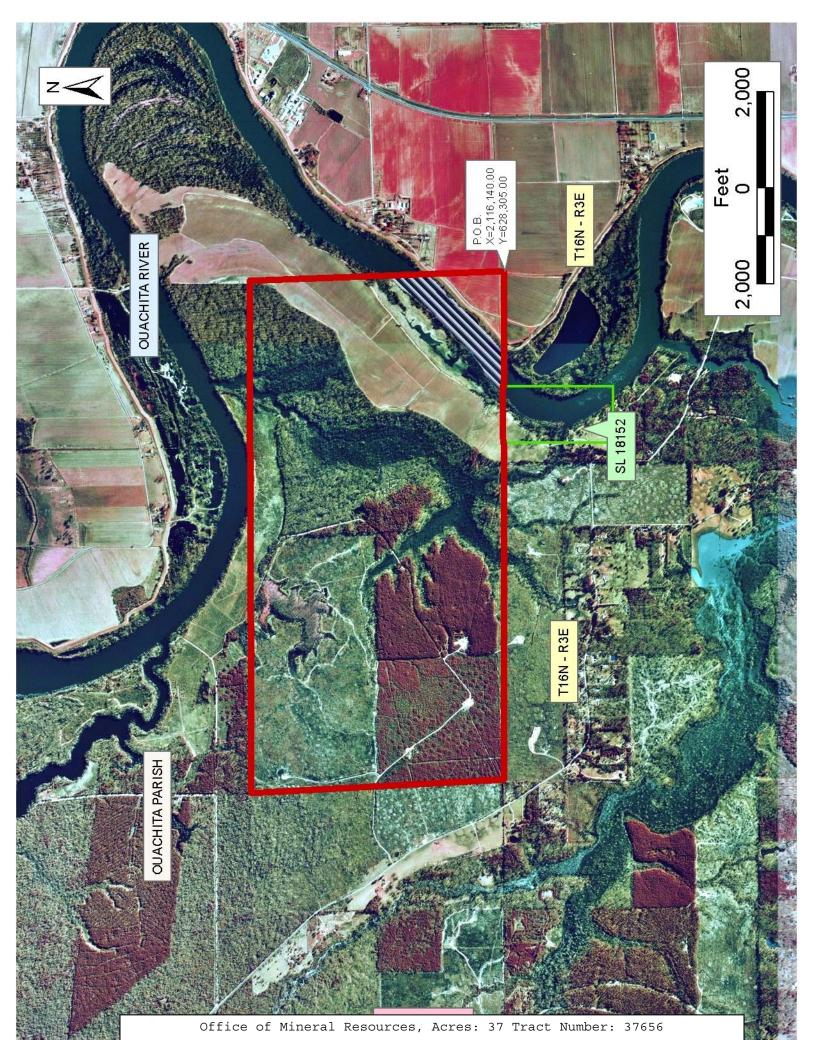
Applicant: HAROLD J. ANDERSON, INC.



TRACT 37656 - Ouachita Parish, Louisiana

All of the lands now or formerly constituting the beds and bottoms of all water bodies of every nature and description the title of which vests in the State of Louisiana, together with all islands arising therein and other lands formed by accretion or by reliction, where allowed by law, excepting tax adjudicated lands, and not presently under mineral lease on August 10, 2005, situated in Ouachita Parish, Louisiana, and more particularly described as follows: Beginning at a point having Coordinates of X = 2,116,140.00 and Y = 628,305.00; thence North 89 degrees 42 minutes 09 seconds West 2,396.03 feet to a point on the East line of State Lease No. 18152 having Coordinates of X = 2,113,744.00 and Y = 628,317.44; thence along the boundary of said State Lease No. 18152 the following courses: North 23.76 feet, West 1,172.90 feet, and South 17.67 feet to a point having Coordinates of X = 2,112,571.10 and Y = 628,323.53; thence North 89 degrees 42 minutes 09 seconds West 7,024.19 feet to a point having Coordinates of X = 2,105,547.00 and Y = 628,360.00; thence North 02 degrees 42 minutes 11 seconds West 5,258.85 feet to a point having Coordinates of X = 2,105,299.00 and Y = 633,613.00; thence South 89 degrees 57 minutes 25 seconds East 10,666.00 feet to a point having Coordinates of X = 2,115,965.00 and Y = 633,605.00; thence South 01 degrees 53 minutes 28 seconds East 5,302.89 feet to the point of beginning, containing approximately 37 acres, all as more particularly outlined on a plat on file in the Office of Mineral Resources, Department of Natural Resources. All bearings, distances and coordinates are based on Louisiana Coordinate System of 1927, (North or South Zone), where applicable.

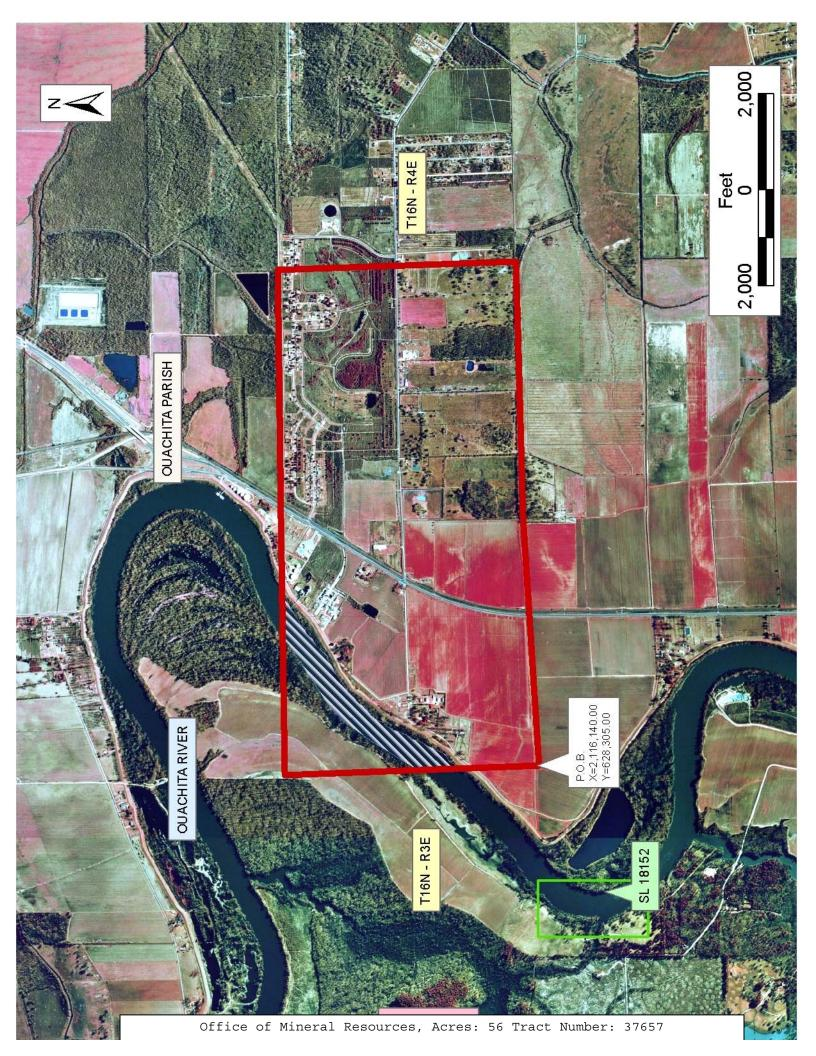
Bidder	Cash	Price/	Rental	Oil	Gas	Other
	Payment	Acre				



TRACT 37657 - Ouachita Parish, Louisiana

All of the lands now or formerly constituting the beds and bottoms of all water bodies of every nature and description the title of which vests in the State of Louisiana, together with all islands arising therein and other lands formed by accretion or by reliction, where allowed by law, excepting tax adjudicated lands, and not presently under mineral lease on August 10, 2005, situated in Ouachita Parish, Louisiana, and more particularly described as follows: Beginning at a point having Coordinates of X = 2,116,140.00 and Y = 628,305.00; thence North 01 degrees 53 minutes 28 seconds West 5,302.89 feet to a point having Coordinates of X =2,115,965.00 and Y = 633,605.00; thence North 89 degrees 28 minutes 08 East 5,286.23 feet to a point having Coordinates of 2,121,251.00 and Y = 633,654.00; thence North 89 degrees 31 minutes 10 East 5,246.18 feet to a point having Coordinates of 2,126,497.00 and Y = 633,698.00; thence South 01 degrees 45 minutes 14 seconds East 4,966.33 feet to a point having Coordinates of 2,126,649.00 and Y = 628,734.00; thence South 88 degrees 44 minutes 45 seconds West 5,345.28 feet to a point having Coordinates of 2,121,305.00 and Y = 628,617.00; thence South 86 degrees 32 minutes 35 seconds West 5,174.41 feet to the point of beginning, containing approximately 56 acres, all as more particularly outlined on a plat on file in the Office of Mineral Resources, Department of Natural Resources. All bearings, distances and coordinates are based on Louisiana Coordinate System of 1927, (North or South Zone), where applicable.

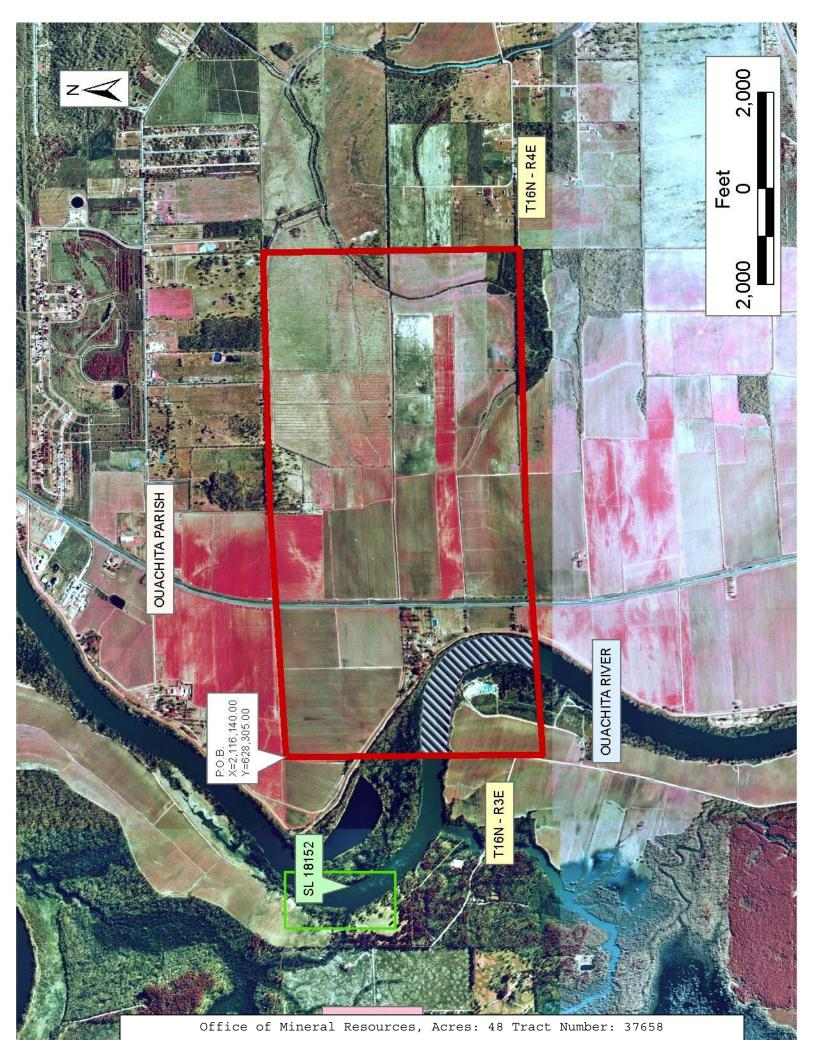
Bidder	Cash	Price/	Rental	Oil	Gas	Other
	Payment	Acre				



TRACT 37658 - Ouachita Parish, Louisiana

All of the lands now or formerly constituting the beds and bottoms of all water bodies of every nature and description the title of which vests in the State of Louisiana, together with all islands arising therein and other lands formed by accretion or by reliction, where allowed by law, excepting tax adjudicated lands, and not presently under mineral lease on August 10, 2005, situated in Ouachita Parish, Louisiana, and more particularly described as follows: Beginning at a point having Coordinates of X = 2,116,140.00 and Y = 628,305.00; thence North 86 degrees 32 minutes 35 seconds East 5,174.41 feet to a point having Coordinates of X =2,121,305.00 and Y = 628,617.00; thence North 88 degrees 44 minutes 45 East 5,345.28 feet to a point having Coordinates of 2,126,649.00 and Y = 628,734.00; thence South 00 degrees 41 minutes 52 East 5,337.40 feet to a point having Coordinates of 2,126,714.00 and Y = 623,397.00; thence South 88 degrees 57 minutes 01 seconds West 5,348.90 feet to a point having Coordinates of 2,121,366.00 and Y = 623,299.00; thence South 86 degrees 11 minutes 36 seconds West 5,211.50 feet to a point having Coordinates of 2,116,166.00 and Y = 622,953.00; thence North 00 degrees 16 minutes 42 seconds West 5,352.06 feet to the point of beginning, containing approximately 48 acres, all as more particularly outlined on a plat on file in the Office of Mineral Resources, Department of Natural Resources. All bearings, distances and coordinates are based on Louisiana Coordinate System of 1927, (North or South Zone), where applicable.

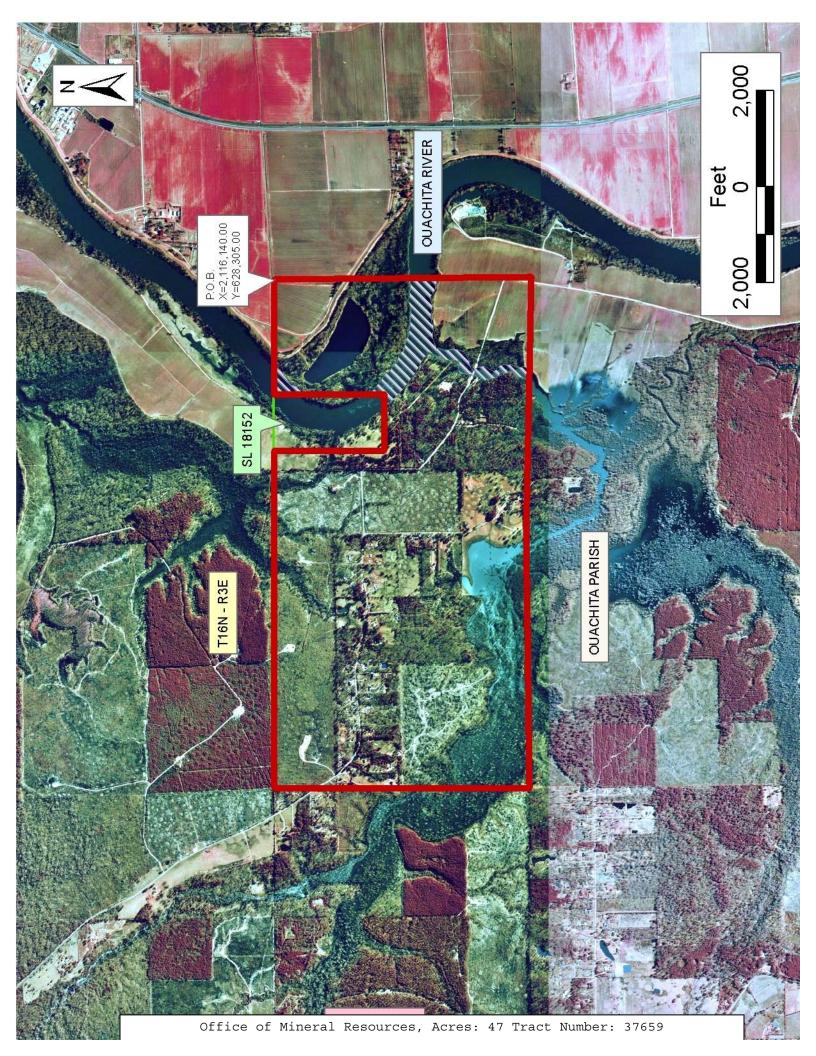
Bidder	Cash	Price/	Rental	Oil	Gas	Other
	Payment	Acre				



TRACT 37659 - Ouachita Parish, Louisiana

All of the lands now or formerly constituting the beds and bottoms of all water bodies of every nature and description the title of which vests in the State of Louisiana, together with all islands arising therein and other lands formed by accretion or by reliction, where allowed by law, excepting tax adjudicated lands, and not presently under mineral lease on August 10, 2005, situated in Ouachita Parish, Louisiana, and more particularly described as follows: Beginning at a point having Coordinates of X = 2,116,140.00 and Y = 628,305.00; thence South 00 degrees 16 minutes 42 seconds East 5,352.06 feet to a point having Coordinates of X = 2,116,166.00 and Y = 622,953.00; thence North 88 degrees 34 minutes 27 seconds West 5,264.63 feet to a point having Coordinates of 2,110,903.00 and Y = 623,084.00; thence South 89 degrees 33 minutes 10 West 5,382.16 feet to a point having Coordinates of 2,105,521.00 and Y = 623,042.00; thence North 00 degrees 16 minutes 48 seconds East 5,318.06 feet to a point having Coordinates of 2,105,547.00 and Y = 628,360.00; thence South 89 degrees 42 minutes 09 seconds East 7,024.19 feet to a point on the West line of State Lease No. 18152 having Coordinates of X = 2,112,571.10 and Y = 628,323.53; thence along the boundary of said State Lease No. 18152 the following courses: South 2,281.83 feet, East 1,172.90 feet, and North 2,275.74 feet to a point having Coordinates of X = 2,113,744.00 and Y = 628,317.44; thence South 89 degrees 42 minutes 09 seconds East 2,396.03 feet to the point of beginning, containing approximately 47 acres, all as more particularly outlined on a plat on file in the Office of Mineral Resources, Department of Natural Resources. All bearings, distances and coordinates are based on Louisiana Coordinate System of 1927, (North or South Zone), applicable.

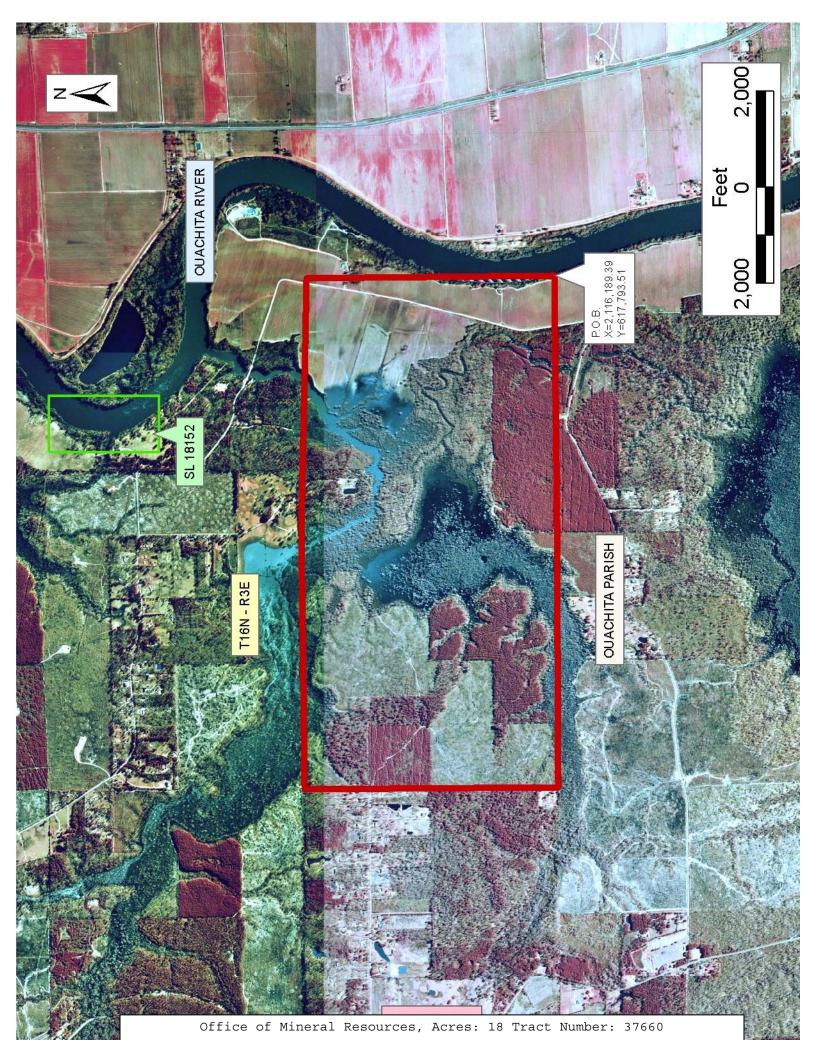
Bidder	Cash	Price/	Rental	Oil	Gas	Other
	Payment	Acre				



TRACT 37660 - Ouachita Parish, Louisiana

All of the lands now or formerly constituting the beds and bottoms of all water bodies of every nature and description the title of which vests in the State of Louisiana, together with all islands arising therein and other lands formed by accretion or by reliction, where allowed by law, excepting tax adjudicated lands, and not presently under mineral lease on August 10, 2005, situated in Ouachita Parish, Louisiana, and more particularly described as follows: Beginning at a point having Coordinates of X = 2,116,189.39 and Y = 617,793.51; thence South 89 degrees 42 minutes 04 seconds West 5,275.46 feet to a point having Coordinates of X = 2,110,914.00 and Y = 617,766.00; thence South 89 degrees 58 minutes 43 seconds West 5,378.00 feet to a point having Coordinates of 2,105,536.00 and Y = 617,764.00; thence North 00 degrees 09 minutes 46 West 5,278.02 feet to a point having Coordinates of 2,105,521.00 and Y = 623,042.00; thence North 89 degrees 33 minutes 10 seconds East 5,382.16 feet to a point having Coordinates of 2,110,903.00 and Y = 623,084.00; thence South 88 degrees 34 minutes 27 seconds East 5,264.63 feet to a point having Coordinates of 2,116,166.00 and Y = 622,953.00; thence South 00 degrees 15 minutes 35 seconds East 5,159.54 feet to the point of beginning, containing approximately 18 acres, all as more particularly outlined on a plat on file in the Office of Mineral Resources, Department of Natural Resources. All bearings, distances and coordinates are based on Louisiana Coordinate System of 1927, (North or South Zone), where applicable.

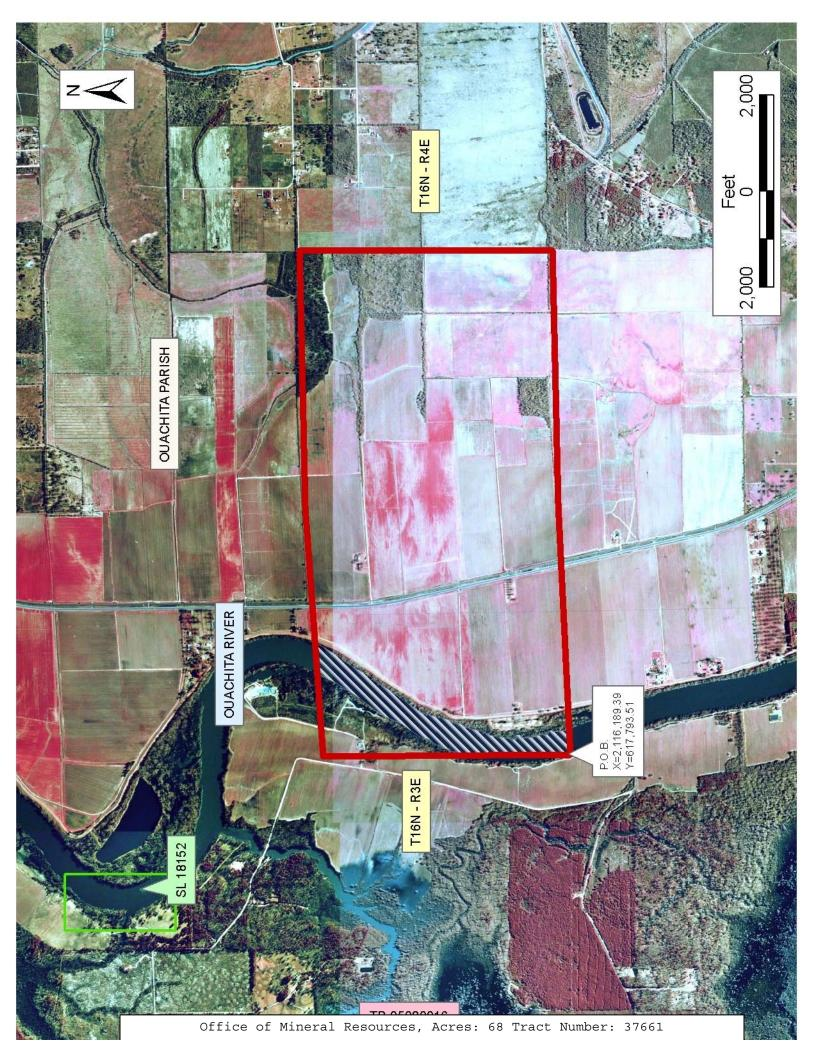
Bidder	Cash	Price/	Rental	Oil	Gas	Other
	Payment	Acre				



TRACT 37661 - Ouachita Parish, Louisiana

All of the lands now or formerly constituting the beds and bottoms of all water bodies of every nature and description the title of which vests in the State of Louisiana, together with all islands arising therein and other lands formed by accretion or by reliction, where allowed by law, excepting tax adjudicated lands, and not presently under mineral lease on August 10, 2005, situated in Ouachita Parish, Louisiana, and more particularly described as follows: Beginning at a point having Coordinates of X = 2,116,189.39 and Y = 617,793.51; thence North 00 degrees 15 minutes 35 seconds West 5,159.54 feet to a point having Coordinates of X =2,116,166.00 and Y = 622,953.00; thence North 86 degrees 11 minutes 36 seconds East 5,211.50 feet to a point having Coordinates of 2,121,366.00 and Y = 623,299.00; thence North 88 degrees 57 minutes 01 East 5,348.90 feet to a point having Coordinates of 2,126,714.00 and Y = 623,397.00; thence South 00 degrees 14 minutes 20 seconds West 5,276.05 feet to a point having Coordinates of 2,126,692.00 and Y = 618,121.00; thence South 88 degrees 59 minutes 02 seconds West 5,300.83 feet to a point having Coordinates of 2,121,392.00 and Y = 618,027.00; thence South 87 degrees 25 minutes 49 seconds West 5,207.84 feet to the point of beginning, containing approximately 68 acres, all as more particularly outlined on a plat on file in the Office of Mineral Resources, Department of Natural Resources. All bearings, distances and coordinates are based on Louisiana Coordinate System of 1927, (North or South Zone), where applicable.

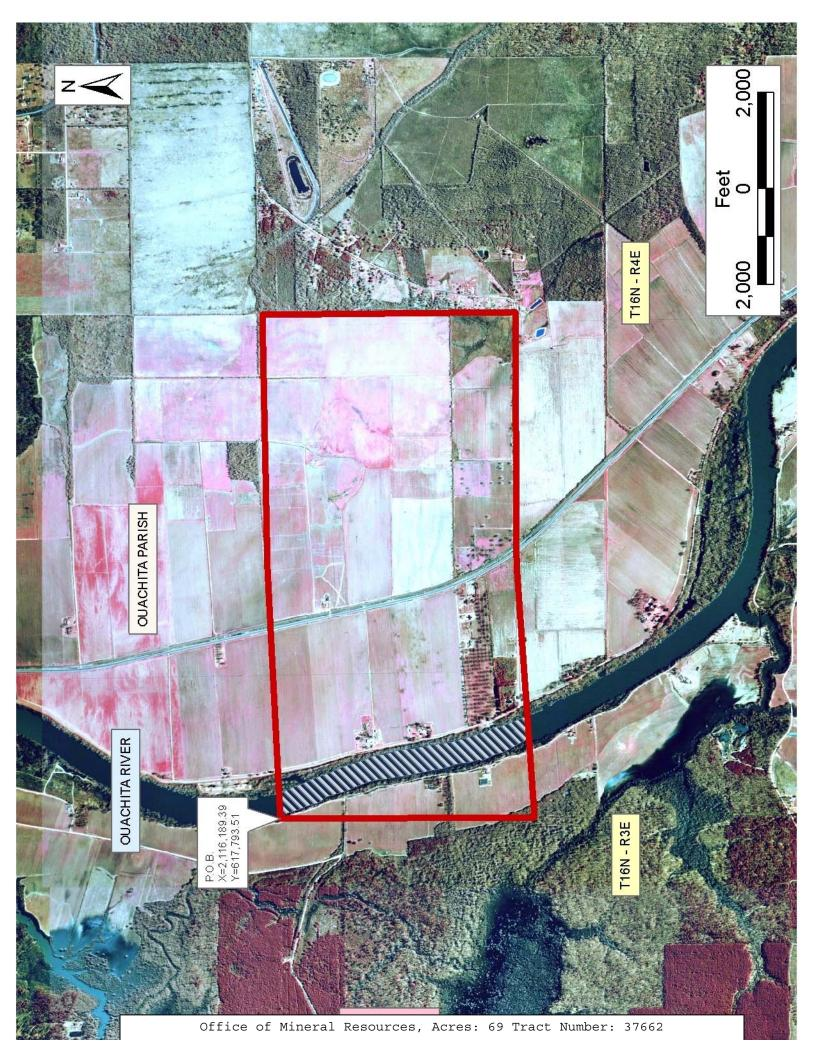
Bidder	Cash	Price/	Rental	Oil	Gas	Other
	Payment	Acre				



TRACT 37662 - Ouachita Parish, Louisiana

All of the lands now or formerly constituting the beds and bottoms of all water bodies of every nature and description the title of which vests in the State of Louisiana, together with all islands arising therein and other lands formed by accretion or by reliction, where allowed by law, excepting tax adjudicated lands, and not presently under mineral lease on August 10, 2005, situated in Ouachita Parish, Louisiana, and more particularly described as follows: Beginning at a point having Coordinates of X = 2,116,189.39 and Y = 617,793.51; thence North 87 degrees 25 minutes 49 seconds East 5,207.84 feet to a point having Coordinates of X = 2,121,392.00 and Y = 618,027.00; thence North 88 degrees 59 minutes 02 East 5,300.83 feet to a point having Coordinates of seconds 2,126,692.00 and Y = 618,121.00; thence South 00 degrees 22 minutes 15 East 5,274.10 feet to a point having Coordinates of 2,126,726.15 and Y = 612,847.01; thence South 89 degrees 57 minutes 24 seconds West 5,290.15 feet to a point having Coordinates of 2,121,436.00 and Y = 612,843.00; thence South 86 degrees 10 minutes 54 seconds West 5,255.67 feet to a point having Coordinates of 2,116,192.00 and Y = 612,493.00; thence North 00 degrees 01 minute 41 seconds West 5,300.51 feet to the point of beginning, containing approximately 69 acres, all as more particularly outlined on a plat on file in the Office of Mineral Resources, Department of Natural Resources. All bearings, distances and coordinates are based on Louisiana Coordinate System of 1927, (North or South Zone), where applicable.

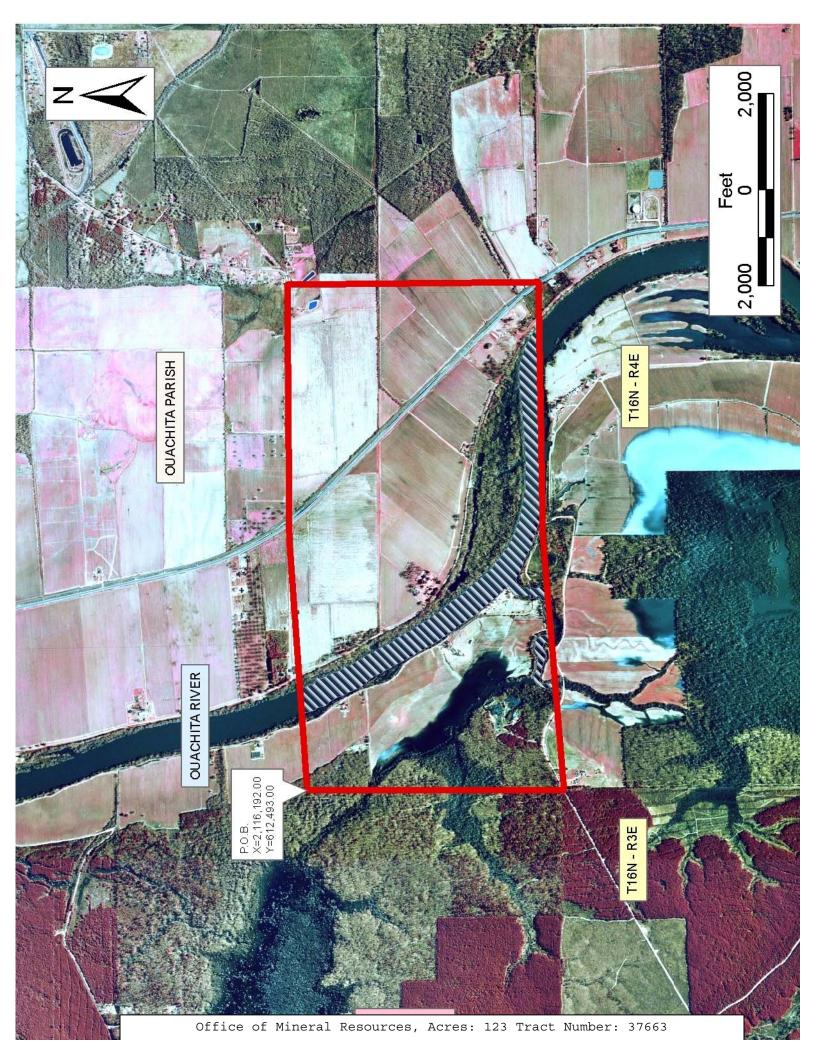
Bidder	Cash	Price/	Rental	Oil	Gas	Other
	Payment	Acre				



TRACT 37663 - Ouachita Parish, Louisiana

All of the lands now or formerly constituting the beds and bottoms of all water bodies of every nature and description the title of which vests in the State of Louisiana, together with all islands arising therein and other lands formed by accretion or by reliction, where allowed by law, excepting tax adjudicated lands, and not presently under mineral lease on August 10, 2005, situated in Ouachita Parish, Louisiana, and more particularly described as follows: Beginning at a point having Coordinates of X = 2,116,192.00 and Y = 612,493.00; thence North 86 degrees 10 minutes 54 seconds East 5,255.67 feet to a point having Coordinates of X =2,121,436.00 and Y = 612,843.00; thence North 89 degrees 57 minutes 24 seconds East 5,290.15 feet to a point having Coordinates of 2,126,726.15 and Y = 612,847.01; thence South 00 degrees 22 minutes 15 East 5,229.12 feet to a point having Coordinates of 2,126,760.00 and Y = 607,618.00; thence South 89 degrees 14 minutes 33 seconds West 5,295.46 feet to a point having Coordinates of 2,121,465.00 and Y = 607,548.00; thence South 85 degrees 38 minutes 01 second West 5,306.40 feet to a point having Coordinates of 2,116,174.00 and Y = 607,144.00; thence North 00 degrees 11 minutes 34 seconds East 5,349.03 feet to the point of beginning, containing approximately 123 acres, all as more particularly outlined on a plat on file in the Office of Mineral Resources, Department of Natural Resources. All bearings, distances and coordinates are based on Louisiana Coordinate System of 1927, (North or South Zone), where applicable.

Bidder	Cash	Price/	Rental	Oil	Gas	Other
	Payment	Acre				



TRACT 37664 - Pointe Coupee and St. Landry Parishes, Louisiana

All of the lands now or formerly constituting the beds and bottoms of all water bodies of every nature and description the title of which vests in the State of Louisiana, together with all islands arising therein and other lands formed by accretion or by reliction, where allowed by law, excepting tax adjudicated lands, and not presently under mineral lease on August 10, 2005, situated in Pointe Coupee and St. Landry Parishes, Louisiana, and more particularly described as follows: Beginning at a point having Coordinates of X = 1,855,613.00 and Y = 737,697.00; thence East 18,480.00 feet to a point having Coordinates of X = 1,874,093.00 and Y = 737,697.00; thence South 18,480.00 feet to a point having Coordinates of X = 1,874,093.00 and Y = 719,217.00; thence West 18,480.00 feet to a point having Coordinates of X = 1,855,613.00 and Y = 719,217.00; thence North 18,480.00 feet to the point of beginning, containing approximately 790 acres, all as more particularly outlined on a plat on file in the Office of Mineral Resources, Department of Natural Resources. bearings, distances and coordinates are based on Louisiana Coordinate System of 1927, (North or South Zone), where applicable.

NOTE: The above description of the Tract nominated for lease has been provided and corrected, where required, exclusively by the nomination party. Any mineral lease selected from this Tract and awarded by the Louisiana State Mineral Board shall be without warranty of any kind, either express, implied, or statutory, including, but not limited to, the implied warranties of merchantability and fitness for a particular purpose. Should the mineral lease awarded by the Louisiana State Mineral Board be subsequently modified, cancelled or abrogated due to the existence of conflicting leases, operating agreements, private claims or other future obligations or conditions which may affect all or any portion of the leased Tract, it shall not relieve the Lessee of the obligation to pay any bonus due thereon to the Louisiana State Mineral Board, nor shall the Louisiana State Mineral Board be obligated to refund any consideration paid by the Lessor prior to such modification, cancellation, or abrogation, including, but not limited to, bonuses, rentals and royalties.

Applicant: LOUISIANA ONSHORE EXPLORATION, L.L.C.

Bidder	Cash	Price/	Rental	Oil	Gas	Other
	Payment	Acre				

